Hurricanes Irma and Maria – Lessons Learnt THE PUERTO RICO SEISMIC NETWORK (PRSN)



Victor Huérfano, PhD, EMS

UNIVERSITY OF PUERTO RICO
MAYAGUEZ CAMPUS
GEOLOGY DEPARTMENT

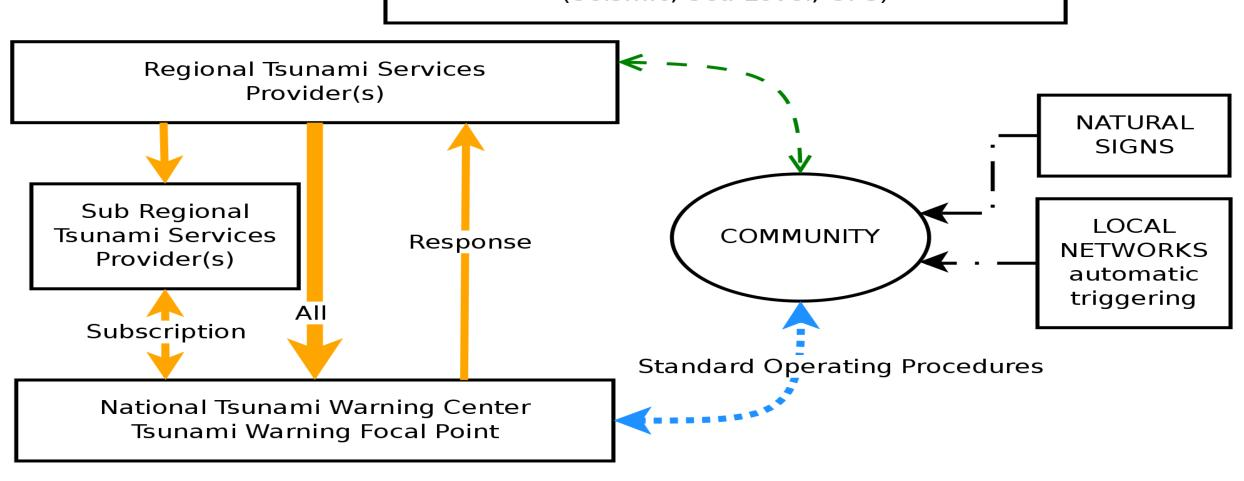
November / 2017

PRSN MISSION

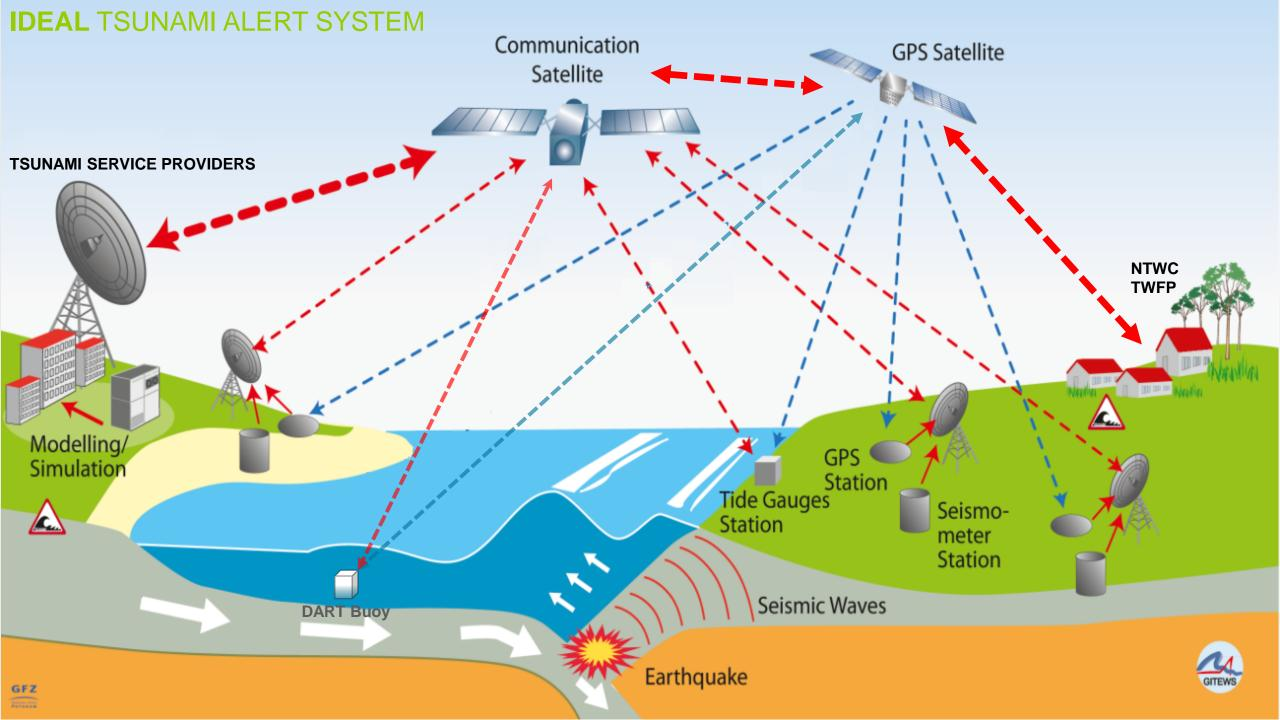
The mission of the Puerto Rico Seismic Network (PRSN) is to monitor and rapidly determine the location and size of all earthquakes and support the TWC to determine the Tsunami alert level in the Area of Responsibility (AOR) and to immediately disseminate this information to concerned agencies, scientists, and the general public. The PRSN compiles and maintains an extensive seismic database of earthquake parameters, continuous waveforms (earthquakes, GPS and sea level) and their effects which serve as a solid foundation for basic and applied earth science/oceanography research in Puerto Rico and the Caribbean.

CARIBE EWS Tsunami Service Model

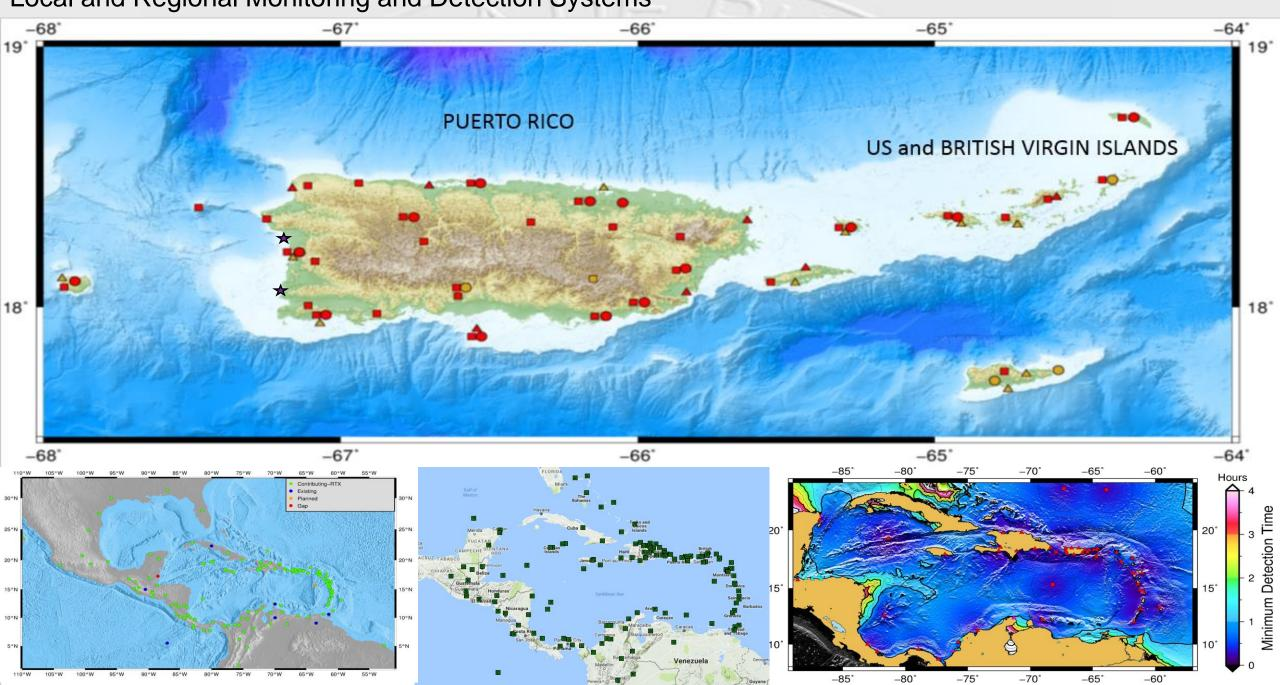
Monitoring Network Operation Services (Seismic, Sea Level, GPS)



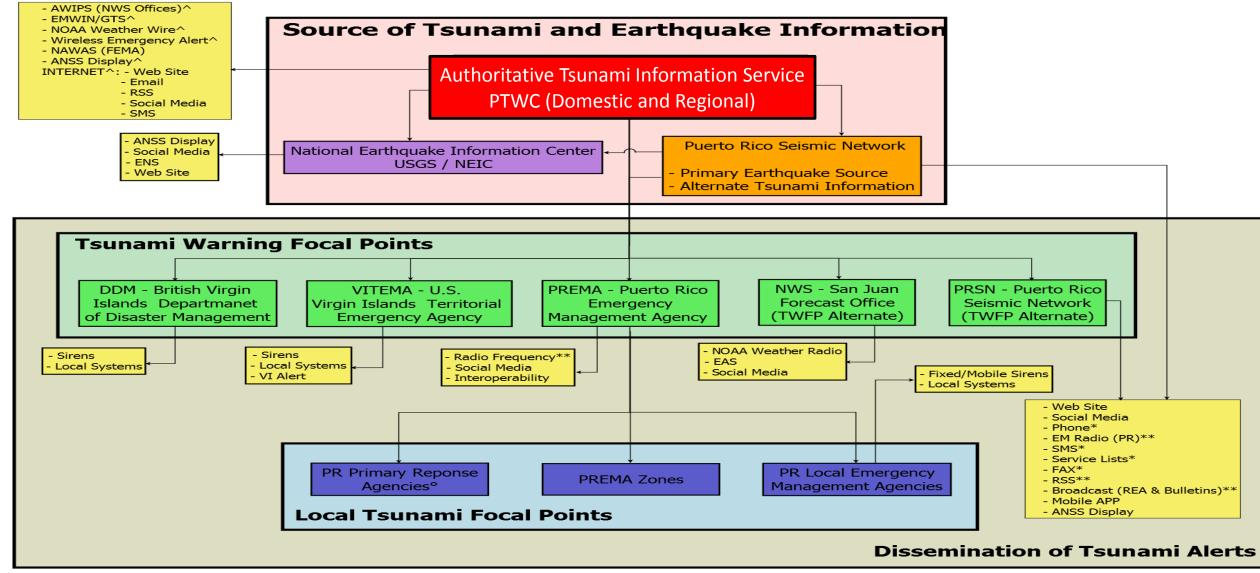
ICG-CARIBE-EWS SOPs (Communication Plan/PTWC enhanced products manual) Member state and territory SOPs for alert dissemination Public information according to ICG-CARIBE-EWS guidelines



Local and Regional Monitoring and Detection Systems

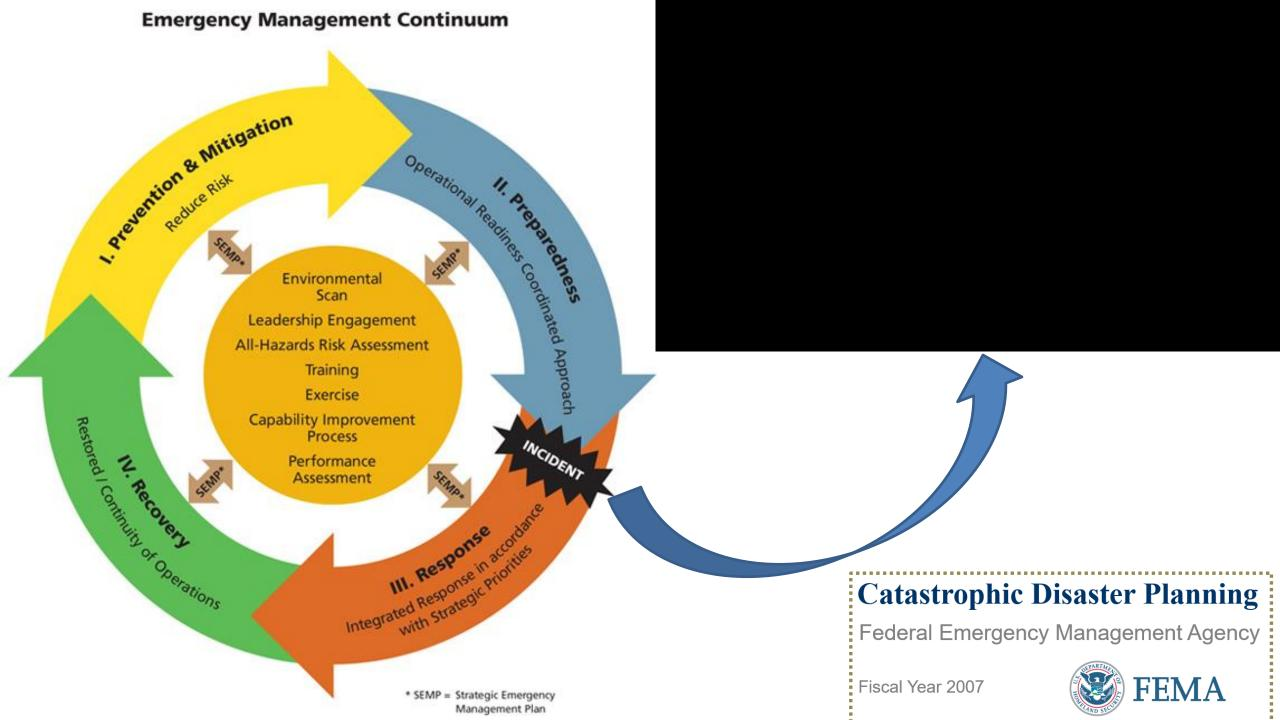


TSUNAMI COMMUNICATION PROTOCOL FOR PUERTO RICO AND THE VIRGIN ISLANDS - Reviewed Dec/2015

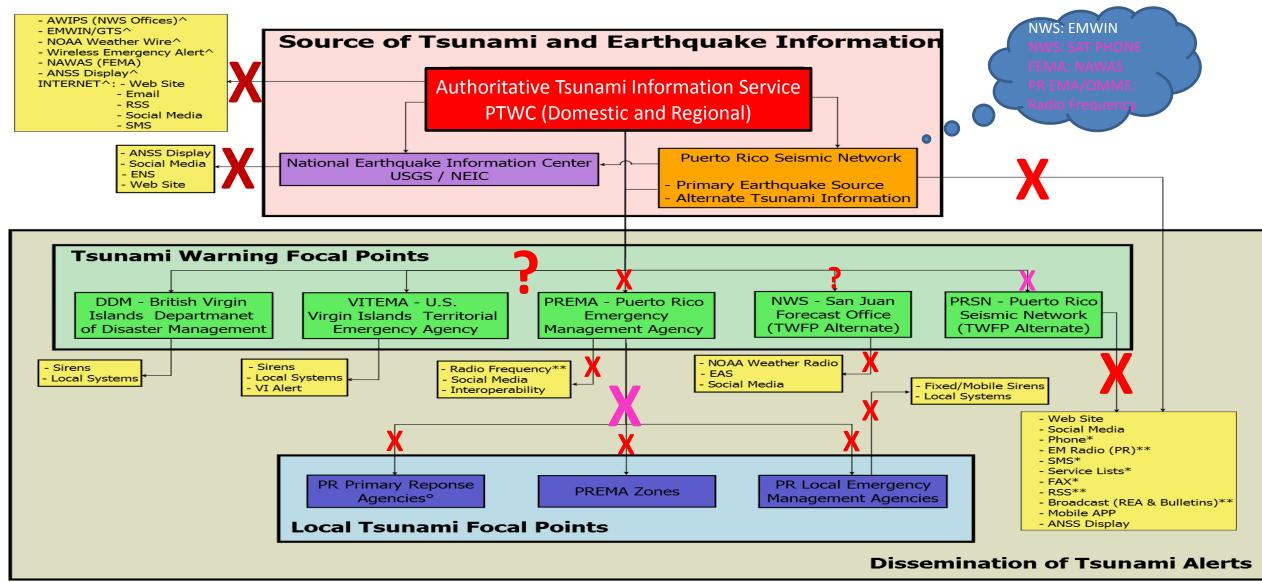


- * By Subscription
- ** Dedicated Services for Responders
- Messages Transmitted Directly form NWS/TWC
- Includes: Police Department
 - Fire Department
 - Emergency MEdical Services
 - PR National Guard
 - PR Electric Power Authority

- Caribe Wave
 - ShakeOut
- Borinquennier
- Scenario-Driven Catastrophic Planning




TSUNAMI COMMUNICATION PROTOCOL FOR PUERTO RICO AND THE VIRGIN ISLANDS - Reviewed Dec/2015



- By Subscription
- ** Dedicated Services for Responders
- Messages Transmitted Directly form NWS/TWC
- Includes: Police Department
 - Fire Department
 - Emergency MEdical Services
 - PR National Guard
 - PR Electric Power Authority

- Partnership



Challenges and Lessons

- Major impact to ALL population
- Large area of impact ALL THE ISLAND
- Mass Evacuations
- Significant infrastructure impacts Ports, Routes, etc
- Catastrophic impact to communications, and vital services (Power, Water, Health, etc..)
- Shortage of supplies and goods
- Breakdown of supply lines -- Regulations
- Evacuee Support & Shelter Management
- Response problems and logistical coordination NIMS
- Delays in emergency mobilizations Personnel and Resources
- Associated risk Pandemics, Social, etc.
- Security and social provisions
- •Estimated loss -- > \$95B

