# IOC of UNESCO Regional Secretariat for IOCARIBE

#### Report to IOCARIBE XVI regarding *Recommendation SC-IOCARIBE-XV.8:* INITIATIVES TO IMPROVE MEMBER STATES HURRICANE OBSERVING FORECASTING CAPACITY

The IOC Sub-Commission for the Caribbean and Adjacent Regions (IOCARIBE),

Aware of the urgency to mobilize a regional effort to enhance hurricane forecasting in the Caribbean region to save lives and protect property,

**Recognizing** that upper ocean measurements of temperature and salinity are needed to improve hurricane intensity forecasts, particularly in cases of rapid intensification,

**Recalling** that NOAA AOML's Physical Oceanography Division and the US Integrated Ocean Observing System (IOOS) are leading a multiinstitutional effort that brings together the research and operational components within NOAA and the university community to implement and carry out sustained and targeted ocean observations from underwater gliders in the Caribbean Sea and south-western tropical North Atlantic Ocean,

**Recalling** that gaps in the ocean observing system in the IOCARIBE region can be addressed by partnerships between nation states such as the high frequency radar network and the hurricane glider picket fence program between the US (NOAA/Atlantic Oceanographic and Meteorological Laboratory, the University of Miami, and the University of Puerto Rico Mayaguez); the Dominican Republic (Dominican Republic National Meteorological Office (ONAMET)) and the National Authority of Marine Affairs (ANAMAR)); the Bahamas (Cape Eleuthera Island School); and many other partners,

Welcomes the *IOCARIBE GOOS establishment of a pilot project on Improvement of Hurricane Observing Forecasting Capacity,* Urges IOCARIBE Member States to:

i) Contribute to this pilot project by deploying instruments to improve hurricane forecasting;

*i)* Report deployment opportunities and facilities to JCOMMOPS in order to maintain a sustained observing system for improved weather forecasting and ocean state estimation; and

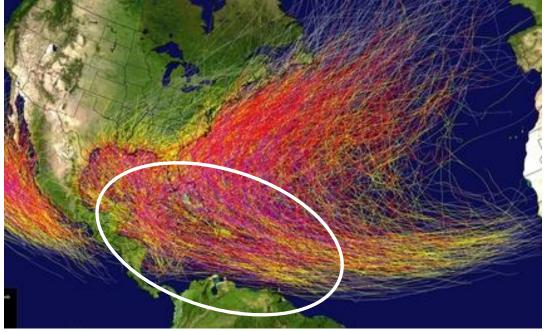
*ii)* Encourage the facilitation of domestic marine scientific research clearances to facilitate instrument deployments.

# Transformative Ocean Observing for Hurricane Forecasting, Readiness, and Response in the Caribbean Tropical Storm Corridor (*a pilot project on Improvement of Hurricane Observing Forecasting Capacity*)

W. Douglas Wilson	University of the Virgin Islands	Anthony Knap	Texas A&M University
Scott Glenn	Rutgers University	Cesar Toro	IOCARIBE
Travis Miles	Rutgers University		

**Project Objectives:** Build supporting physical and social infrastructure and conduct a long-term, critical-region sampling program using Autonomous Ocean Gliders, High Frequency Radars (HFRs), and other existing and developing technologies to provide real-time information resulting in hurricane forecast improvement. Improved forecasts will support new generations of local storm surge / precipitation / wave and coastal impact models and guidance used to directly enhance resilience. The effort will:

- Strive for appropriate observation density, diversity, and utilization for a sustained, meaningful regional impact;
- Create a regionally distributed supporting infrastructure including operations, education, training, and workforce development;
- Engage a diverse and influential group of partners to convert forecasts to products to local action;
- Lead to a sustained, expanded, regional Ocean Observing System based on GOOS principles.



#### Progress and Activities during 2019-2021:

Gliders - Hurricane Gliders (with many partners - 15 Deployments, 1200+ Days, 20,000 Profiles)
 Emphasis on using glider data to improve NOAA hurricane forecast ocean models
 Including international missions in BVI, Anguilla, and Dominican Republic

High Frequency Radar – existing in MX, PR; under construction in USVI; planned for Cuba

Drifting Buoys – Supported Tropical Shipping Line in E Caribbean; looking for partners to complete coverage

## Funding considerations / Future plans / Donors

Gliders – USG funding from NOAA Hurricane Supplemental ; US IOOS; US Navy; Universities and Research Institutions
 US UN Decade "Ocean Shot" - proposed
 Vetlesen Foundation Challenger Mission for international glider missions

HF Radar – IOOS; GoM; MEX;

Drifting Buoys – NOAA Global Ocean Monitoring and Observation; part of Surface Velocity Program, DBCP

### Future Workplan and budget 2021 – 2022

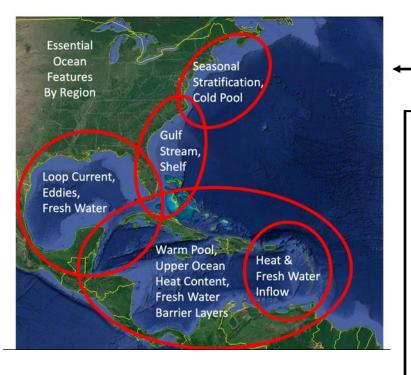
- Hurricane Gliders (US NOAA, IOOS, Navy), including Saildrones
   CARICOOS PR, USVI HF Radars
   MX, Cuba HF Radars
   Drifting buoys
   CORREDORES E Caribbean Glider mission
   NOAA AOML Dominican Republic, Bahamas Glider missions
- 2022 NOAA EEOOTT [EXTREME EVENT OCEAN OBSERVING TASK TEAM] field program, similar to above more expansive

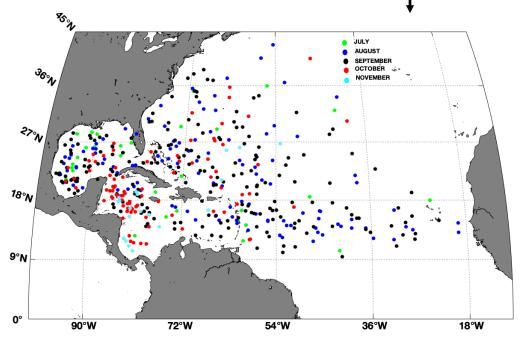
#### **UN Decade Involvement, Needs and Recommendations**

UN Initiative for IOCARIBE "Transformative Ocean Observing for Hurricane Forecasting, Readiness, and Response in the Caribbean Tropical Storm Corridor" described here Similar proposed in US under US "Ocean Shot" initiative

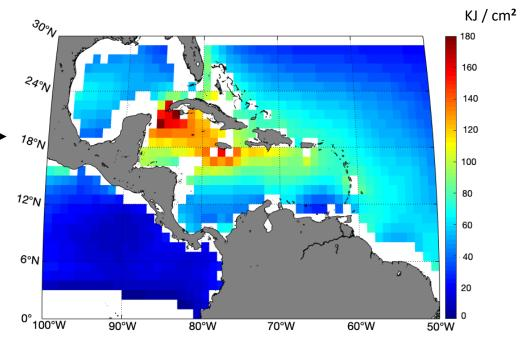
Recommendations Members support *SC-IOCARIBE-XV.8, including:* 

- JCOMM GOOS WMO Initiate regional OCEAN OPS organization similar to Mediterranean
- Collaborative research agreement among IOCARIBE countries for operational ocean observations (starting with gliders) similar to ARGO float and Drifter programs

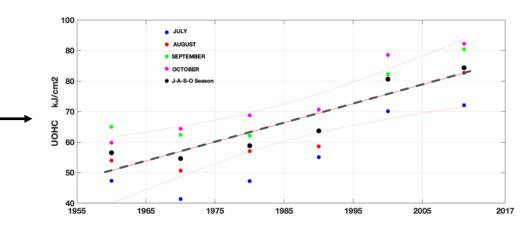




Tropical Cyclone Rapid Intensification (defined as >30 kt increase in 24 hours) Based on HURDAT2 (1851-2019)



Mean Upper Ocean Heat Content in kJ/cm<sup>2</sup> from World Ocean Atlas WOA18 Period 2005-2017 Hurricane Season (July-August-September-October)



Caribbean-wide Upper Ocean Heat Content World Ocean Atlas WOA18 Decadal data Hurricane Season (July-August-September-October) Linear Trend = 0.62 kL / cm<sup>2</sup> / Year

#### Rationale

Critical Essential Ocean Feature (Upper Ocean Heat Content) for Hurricane Intensification is STRONG and STRENGTHENING. Potential Assets (Platforms, Projects)

## HF Radar on uninhabited Mona Island, Puerto Rico

HF Radar solar power array in Texas.









#### **Ultimate System Vision**

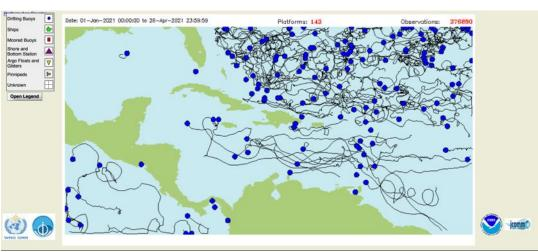
#### GLIDERS

Upper: In 2020 there were over **20,000** new TS profiles in the NE Caribbean/W Tropical Atlantic Lower: Proposed 2021 Eastern Caribbean Inflow mission





DRIFTING BUOYS Jan – April 2021 shown. To sample the Caribbean, drifters must be launched IN the Caribbean.



 Future Glider Operating Areas:

 Inflow, Outflow,

 Central, Western, Southern

# HF RADAR

Upper: Outflow HF Radar Network (already in MX, FL; Cuba site scouting completed, first install covid delayed) Lower: Inflow HF Radar Network (already in PR, USVI)

