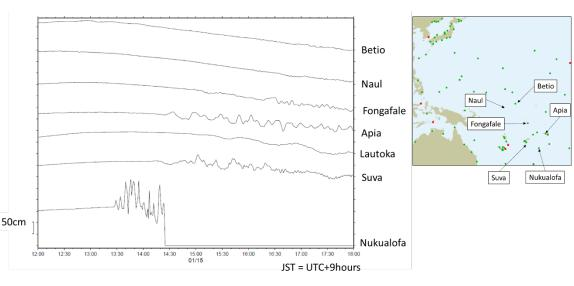
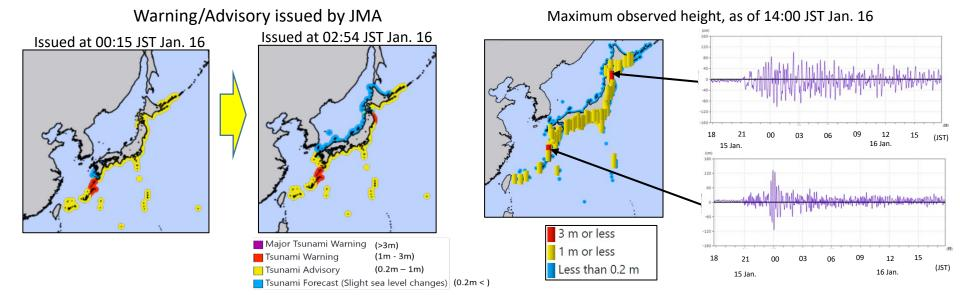
JMA's operations against sea level changes caused by Hunga-Tonga Hunga-Ha'apai Eruption

Satellite image of eruption by JMA'S Meteorological Satellite (Himawari) , as of January 15th 14:00 JST = UTC+9hours

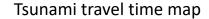
January 13 14.00 J31 = 01C. Should

Sea level changes of overseas gauges





Estimated tsunami arrival to Japan and atmospheric pressure changes



—— 現地気圧

