## SMART Subsea Cables for Observing the Ocean and Earth: Update for TT TWO

## <u>SMART: Science Monitoring And Reliable Telecommunications</u>



Π

## **Bruce M. Howe**

ITU/WMO/IOC Joint Task Force University of Hawaiʻi at Mānoa





021 United Nations Decade of Ocean Science for Sustainable Development







TOWS-WG Task Team on Tsunami Watch Operations (TT TWO) 21-22 February 2022





# SMART, Tsunami, and IOC

#### **PLAYERS**

ITU WMO UNESCO-IOC Joint Task Force SMART Subsea Cables UNESCO-IOC Tsunami Program, TOWS-WG UNESCO-IOC ICG/PTWS, ICG/NEAMTWS, ICG/IOTWMS, ICG/CARIBE-EWS UNESCO-IOC Global Ocean Observing System (GOOS) UN Decade for Ocean Science for Sustainable Development 2021-2030

## IOC Dec A-31/3.4.1: Warning Mitigation Systems for Ocean Hazards (July 2021)

- Decides that the Draft 10-Year Research, Development and Implementation Plan for the UN Decade Tsunami Programme is dedicated to achieving transformational advances in tsunami detection, measurement and forecasting, including tsunamis generated by non-seismic sources. The programme includes the following focus areas related to tsunami warning capabilities:
- ... deploy new technologies to address observational gaps that cannot be covered by existing networks embracing. This would include the widespread implementation of scientific instrumentation on deep-ocean telecommunications cables as developed by the ITU/WMO/UNESCO-IOC Joint Task Force (JTF) SMART Subsea Cables effort; and submission of Programme to the UN Decade of Ocean Science for Sustainable Development;



# SMART, Tsunami, and IOC



# THE OCEAN DECADE

## The Science We Need for the Ocean We Want

Inclusion of SMART Cables in the 10-Year Research, Development and Implementation Plan for the UN Decade Tsunami Programme.

via

The IOC Tsunami Programme Science Committee (SC) is developing this plan, to deliver to TOWS-WG XVI in February 2023.

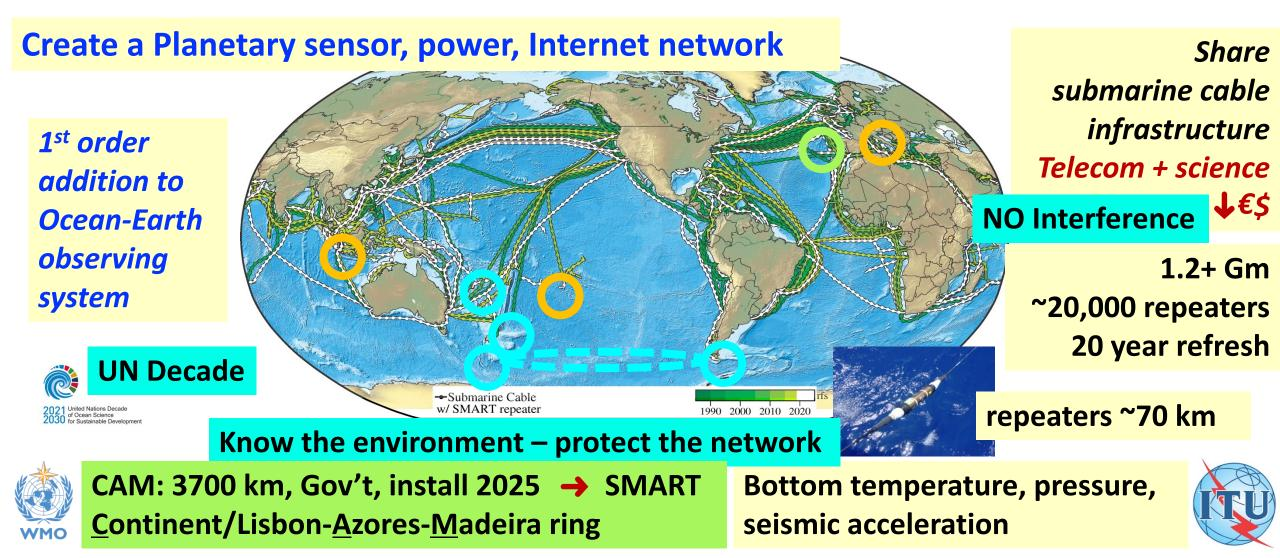
Assuming endorsed, TOWS-WG will present to the IOC Assembly in June 2023.



# **SMART Subsea Cables**



## Global Array: Climate, Oceans, Sea Level, Earthquakes, Tsunamis



## L'alerte précoce de tsunami : des programmes déployés à partir de 2004



Place	Year	Mag	H (m)	Deaths
Chile	1960	9.5	25	6000
Alaska	1964	9.2	30	132
Mindinao	1976	7.9	9	7,800
Tumaco	1979	8.1	6	350
Hokkaido	1993	7.8	30	250
Papua New Guinea	1998	7.1	15	2200
Sumatra	2004	9.2	33	230,000
Solomon Island	2007	8.1	12	52
Samoa	2009	8.1	14	189
Maule, Chile	2010	8.8	3	525
Tohoku	2011	9.0	10	19,000
Palu	2018	7.5	7	~2000?

Le 26 décembre 2004 : magnitude de 9,1 - l'océan Indien - 220 000 personnes trouvent la mort dans plusieurs pays

Le 11 mars 2011 : magnitude de 9 - Japon - 19 000 personnes périssent - inondation de la centrale nucléaire de Fukushima le pire accident nucléaire depuis celui de la centrale soviétique de Tchernobyl en 1986


From Alcatel Submarine Networks





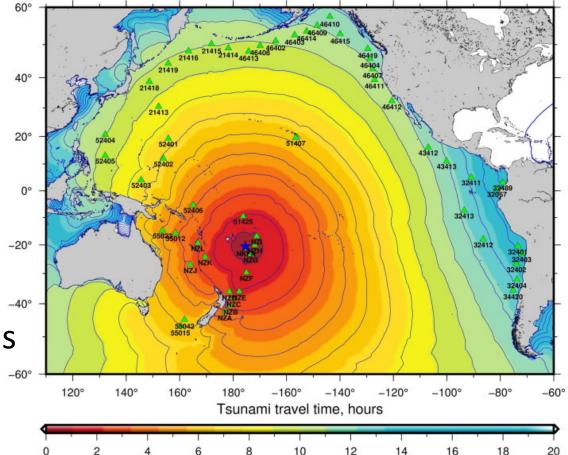


# Tonga Event



The earth is always presenting new surprises – the unknown Truly global network

## **Global Scale**



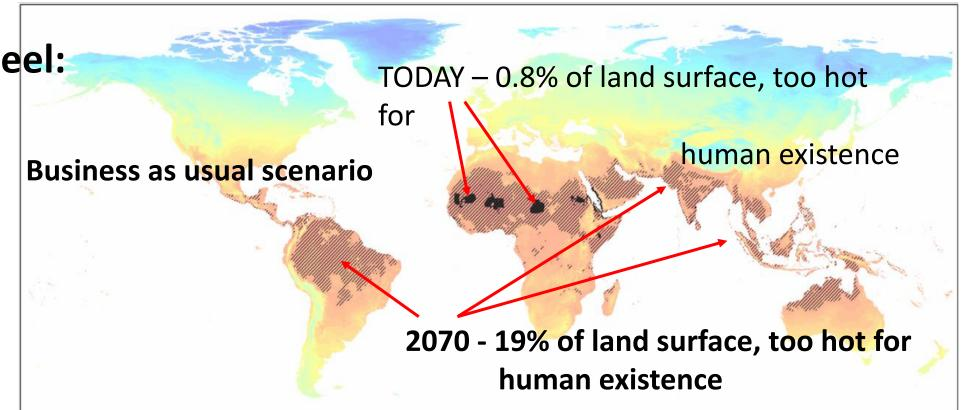
# Why SMART?

## Ocean is Climate Flywheel: Stores Heat, CO2 Determines

future

Temperature

# 1 billion displaced for every 1°C of additional **global warming**



## Mean Annual Temperature > 29 °C

Xu, C., et al. (2020) Future of the human climate niche, PNAS, May 2020, 201910114; DOI:10.1073/pnas.1910114117





## **Climate change – humanity's greatest existential threat**

# **Societal and environmental issues**

## **SMART: UN Decade of Ocean Science Project**

Climate

**SDG 13** 



14 LIFE BELOW WATER

- Climate change - ocean temperature, circulation direct impact on societies, short and long term

Ocean **SDG 14** 

UN

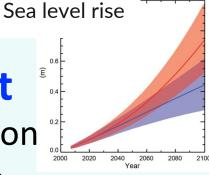
DRR



- Sea level rise hazard for coasts, islands, cities
- - **Disaster Risk Reduction** tsunami and earthquake monitoring throughout ocean basins and coastal margins



- Societal Connectivity - Enable progress with resilient and sustainable telecom infrastructure





Tsunami



# UN Decade of Ocean Science for Sustainable Development 2021 - 2030




#### Challenge 5: Ocean-Climate nexus

- Contribute to monitoring the atmosphere-oceanclimate-Earth system
- Ocean heat, circulation, time/space variability
- Secular changes of tidal coefficients

Lives and Infrastructure

**Outcome 4: Predicted Ocean** 

## Challenge 6: Early warning services



- Early warning earthquakes and tsunamis
- Mitigate coastal flooding, exacerbated by sea level rise.

## Outcome 5: Safe Ocean

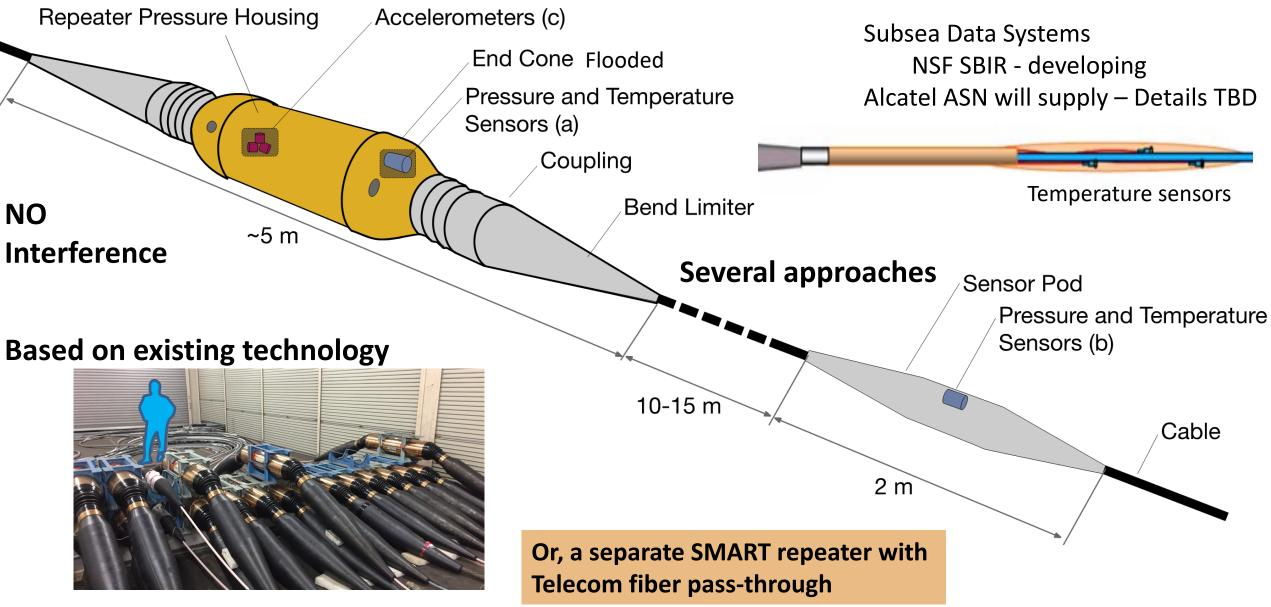
Challenge 7: Sustainable ocean observing system

## Absolutely!

- Potentially 1000s
   SMART repeaters
- Global, real time, long life, reliable, sustained, maintained, expandable
  - QC'ed data to users
  - Capacity building
- Programme office all stakeholders
   Outcome 6: Accessible Ocean



## **SMART Repeaters**





# **SMART Cables - Europe**



#### • CAM2

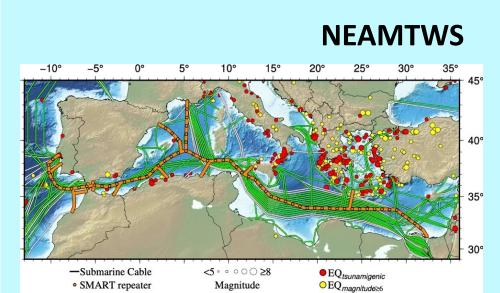
- Domestic, international connections, Digital hub
- 1755 earthquake tsunami
- Seismic, tsunami, ocean, environment
- 3700 km, 50 SMART repeaters, €120M
- RFP 2022, Ready For Service 2025
- ANACOM connection to telecom

#### Risk analysis ((V. Silva, pers. comm.)

- Improved EEW (10 s) with less loss of life will more than pay for the system
- Next: include infrastructure and tsunami inundation LEA Listening to the Earth under the Atlantic

- Wet Demo, Install 2022
- Three test SMART
   repeaters (sans telecom)

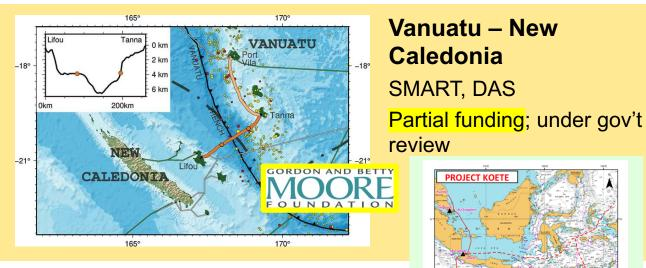




- MEDUSA
- Install 2024/25
  - Possibly up to
     ~60 SMART
     repeaters on
     main cables
- Improve coverage
   for large regional
   area
- Raising funds for SMART capability now



# **SMART Cables - Pacific**



# NA-CBT 2019 NA-CBT 2021 Name Name Selfultion Antimeter Selfult

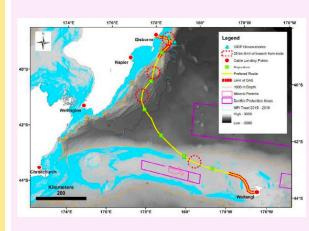
#### Indonesia

In country development Ina-CBT Single ended test systems underway Follow with Makassar Strait, with telecom

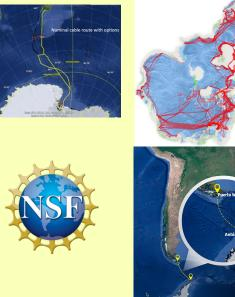
#### PROJECT KOETE PROJECT KOETE AUST AUST

#### **Project Koete**

Perth-Darwin-MalaysiaCommunitiesCommunitiesContract Q1 2022SMART integralRFS Q4 2025Raising fundsSMART integral

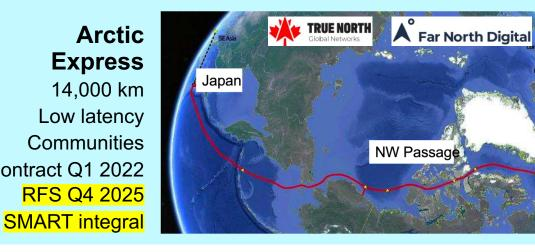


NZ–Chatham Islands SMART + DAS + BUs/nodes Under gov't review (MBIE)



Antarctica – NZ Improve connectivity SMART Cable Workshops, NSF, NAS, Chile

Europe





# **SMART Cables – Moore Foundation Project**

#### LEAD

**PI Bruce Howe** University of Hawai'i at Mānoa

FUNDING: 2022 – 2026, \$7M

## **GORDON AND BETTY** UNDAT

**Univ Texas Austin University of Otago, NZ** 

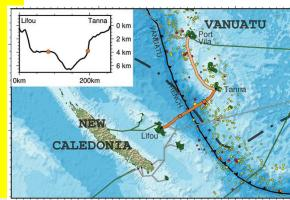
University of Hawai'i at Mānoa National University of Vanuatu (NUV) **Pacific Community (SPC)** Louisiana State University (LSU) California Institute of Technology Subsea Data Systems

French Institute for Research and Sustainable Development (IRD) Vanuatu Meteorology and Geohazards Department (VMGD)

**COLLABORATORS** 

**GNS New Zealand – Bill Fry** International Tsunami information Center – Laura Kong

#### Expect Deploy 2025



#### **GOAL**:

SMART cables become the world standard, leading to a global network for sustained ocean observation, geophysical study of earthquakes, and earthquake and tsunami warning in a world with rising sea levels.

## **Objectives:**

- Lay groundwork for science and early warning use by simulations of the observing system before deployment, data analysis after deployment, and sustained scientific operation.
- Apply results to the modest-scale 300 km Vanuatu-New Caledonia system and extract scientific results from this active tectonic subduction zone and dynamic ocean region. Demonstrate SMART earthquake and tsunami early warning.
- Establish the international project office for Joint Task Force Scientific Monitoring And Reliable Telecommunication • cables to facilitate adoption of scientific sensors in all new telecommunications cables to reach a global scale.



# **UN Connections**



#### • ITU

- Host Secretariat, web page, workshops, etc
- SecGen articles in trade journals
- Circular letter to member states, cc'ed to suppliers, OTTs, Regulators, Banks, UN hierarchy
- WTSA-20 SMART Resolution, WTDC-22 and PP-22 amend climate/DRR resolutions, SG15/Q8 Recommendations

## • UNESCO IOC

- Part of Tsunami Programme,
- In process GOOS Project
- WMO
  - Liaise with Data Buoy Coordination Panel (includes DART, fixed moorings)
  - Will help in using GTS, data distribution
- SMART and the UN Decade of Ocean Science for Sustainable Development
  - Endorsed as Project of Decade, affiliated with Tsunami and GOOS Co-Design Programmes
  - Example of Blue Economy leverage \$5B/y industry, 170-year experience, "new" funding?
  - Maximize societal benefits from submarine cables



# **Concluding Remarks**

- SMART systems becoming reality
- PTWS WG2 Task Team: Integrated PTWS Sensor Networks for Tsunami Detection and Characterisation:
  - Continue to work together
  - Need to coordinate these activities with other ICGs, internationally, Moore project, etc., and include SMART cables
- UN Decade Tsunami Programme SMART will be participating as an endorsed Project, affiliated with Tsunami Programme and GOOS
- New paper: SMART Subsea Cables for Observing the Earth and Ocean, Mitigating Environmental Hazards, and Supporting the Blue Economy, FES, 2022.



- Move forward SMART Cable clause from ICG/PTWS-XXIX Executive Summary as is:
  - The **TT-TWO encourages** the JTF **SMART** Cable project to continue its activities to promote current and future projects for "wet demonstrators," pilots, and operational SMART cable systems, **further encourages** the IOC to actively participate as a full member in the JTF, also encourages IOC Member States to endorse the ITU WTSA-20 SMART Resolution through their ITU focal points.





# **Recommendation 2 - TT TWO to TOWS-WG**

- Move forward SMART Cable clauses from Recommendation ICG/PTWS-XXIX.3 Tsunami Detection, Warning and Dissemination, adding EOV clauses:
  - Further and considering the crucial role ocean bottom pressure observations play for tsunami detection, and
  - Considering that the Global Ocean Observing System has established Essential Ocean Variables (EOVs) with attributes of relevance, feasibility and cost effectiveness, and
  - Considering further that ocean bottom pressure meets such criteria as an EOV for tsunami detection, and
  - Noting that two UN Decade of Ocean Science activities, Project Science Monitoring And Reliable Telecommunications (SMART) Subsea Cables: Observing the Global Ocean for Climate Monitoring and Disaster Risk Reduction, ID 94, and Programme Deep Ocean Observing Strategy (DOOS), are actively working together to advance ocean bottom pressure as an EOV in the GOOS Framework of Ocean Observing and within the Ocean Decade Tsunami Programme,
  - Recognizing that by establishing ocean bottom pressure as an EOV, this variable will be observed more ubiquitously for the benefit of all sectors and stakeholders of the ocean observing community, including the IOC Tsunami Programme,
  - **Recommends** IOC Member States to endorse the efforts of JTF SMART Cable and DOOS to establish ocean bottom pressure as an Essential Ocean Variable within GOOS.