





Sub-Commission for the Caribbean and Adjacent Regions

Intergovernmental Oceanographic Commission

Subcomisión para el Caribe y Regiones Adyacentes

INTERNATIONAL MARINE SCIENCE CONFERENCE ON IOCARIBE GOOS

JOHN CORTINAS, PHD

DIRECTOR, NOAA ATLANTIC OCEANOGRAPHIC AND METEOROLOGICAL LABORATORY VICE - CHAIR, IOCARIBE - GOOS

Ocean Observations



Why are Ocean Observations Important?





Forecasts

Study and Im Understand Ocean Currents

Improve Weather & Climate



Observe and S Detect Climate Change \$

Support the Blue Economy



Monitor Ocean Acidification & Water Quality



Validation for

Satellite

Observations



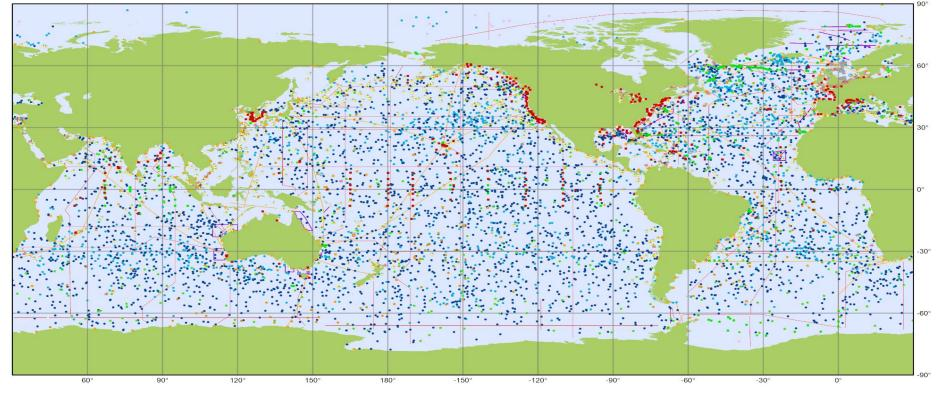
Improve Safety and Protection

Global Ocean Observing System



Vision: By 2030, we will have a truly global ocean observing system that delivers the essential information needed for our sustainable development, safety, wellbeing and prosperity.





Global ocean observing system

Ľ

May 2021

In situ operational platforms monitored by OceanOPS

- 0 Polar buoys - DBCP
- \odot Animal borne sensors

Fixed systems

- Tsunameters DBCP
- -

- Ocean reference stations OceanSITES
- Sea level gauges GLOSS
- High Frequency radars
- Ship based measurements
 - Manned weather stations SOT/VOS
 - Automated weather stations SOT/VOS

Radiosondes - SOT/ASAP 3

Reference lines and areas

- A Repeat hydrography GO-SHIP
- eXpendable BathyThermographs SOT/SOOP
- Sampled sites OceanGliders



Generated by ocean-ops.org, 2021-06-11 Projection: World Plate Carree (-150.0000)

Mobile systems

Core floats - Argo

Deep floats - Argo

Drifting buoys - DBCP

Biogeochemistry floats - Argo

Underwater gliders - OceanGliders

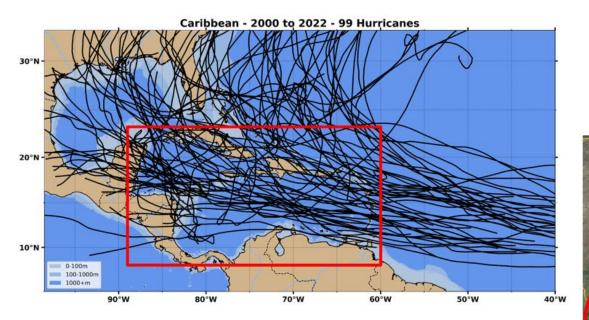
- - <u>
 </u>
 - ٠ Offshore platforms - DBCP
 - Moored buoys DBCP

Tropical Atlantic & Caribbean

Climate change, weather, marine resources, energy, tourism, marine spatial planning




Tropical Atlantic & Caribbean





Current Observations



- 09:00 10:00 Introductions & Opening Remarks
- 10:00 10:45 **GOOS Program Overview & Regional Alliances**
- 11:00 12:00 IOCARIBE Programs and Decade Actions in the TAC Region
- 13:00 15:00 Leveraging regional and international networks and furthering engagement
- 15:30 16:45 **Open Discussion and Recommendations for the 17th Session of IOCARIBE**
- 16:45 17:00 **Closing**

- Raise awareness of the importance of ocean obs in the TAC
- Recommend governance
- Identify way forward



Thank you Muchas gracias Merci beaucoup

John Cortinas john.cortinas@noaa.gov