# Increasing Ocean Observations in the Caribbean Region to Enhance Marine Governance

David A. Farrell, PhD

Principal

Caribbean Institute for Meteorology & Hydrology

Husbands, St. James, Barbados

# FUNCTIONS OF THE CARIBBEAN INSTITUTE FOR METEOROLOGY & HYDROLOGY (CIMH)

- WMO Regional Training Centre Trains various categories of meteorological and hydrological personnel;
- Centre for research in meteorology, climatology hydrology and associated sciences and their applications;
- Regional Climate Data Centre Data collection, quality assurance, storage, & dissemination;
- WMO Regional Instrument Centre Design, finance, procure, install, maintain, repair, and calibrate regional meteorological & hydrological networks and instruments;
- Regional Centre of Excellence for Training in Satellite Meteorology – one of 13 such centres in the world specializing in the development and delivery of satellite derived meteorological products and services;

- WMO Regional Climate Centre develop and deliver climate products and services to climate sensitive sectors across the region.
- Caribbean Centre for Climate and Environmental Simulations — procure and maintain regional computational infrastructure to support regional climate and environmental modeling
- WMO Pan American Centre for Sand & Dust Storm Warning Advisory and Assessment System (SDS-WAS) — Supports the development of aerosol-based observation and forecasting products to support air quality early warning systems;
- Regional Marine Forecasting Support Centre develop marine products and services to improve ocean policy and governance;
- Advisor to regional governments on climate, meteorology, water related matters;
- Provide specialized services to industry.

# CARIBBEAN REGIONAL MARINE FORECAST SUPPORT CENTRE (CIMH)

### Goal:

- Create a regional marine forecast support centre at CIMH that takes advantage of the existing infrastructure, competencies, resources, products and services as well as international partnerships and collaborations already present at CIMH, to develop a suite of products and services that improve (i) the operations of marine based sectors in the region, (ii) improve marine ecosystems and fisheries, and (iii) ocean governance, planning and policies.
- Approved in by the Caribbean Meteorological Council in November 2021.

AGENDA ITEM 6(iii)

VISIT OF WMO EXPERT WITH A VIEW, INTER ALTA TO ASSESSING THE REQUIREMENTS FOR TRAINING MARINE METEOROLOGICAL PERSONNEL

Idea of having a robust related marine programme at CIMH dates back to 1971/1972 meetings of the Board of Governors of the CIMH and the Caribbean Meteorological Council.

Unfortunately, the concept was not advanced until recently.

Co-ordinating Group of C I C A R, which was held in Trinidad from 29th March through 3rd April, 1971, recommended that the International Co-ordinator for CICAR should request the Secretary of the Inter-Governmental Oceanographic Committee to approach interested international organisations with a view to establishing a programme in maritime meteorology and physical oceanography at the Institute for a period of not less than three years; noting also that WMO Congress VI agreed that a WMO expert should visit maritime developing countries with a view, inter alia, to assessing the requirements for training marine meteorological personnel; agreed to recommend that Council request WMO to arrange for the expert's visit to the Caribbean to take place as soon as possible so as to take full advantage of the presence of the international experts at the Institute under the Special Fund Project.

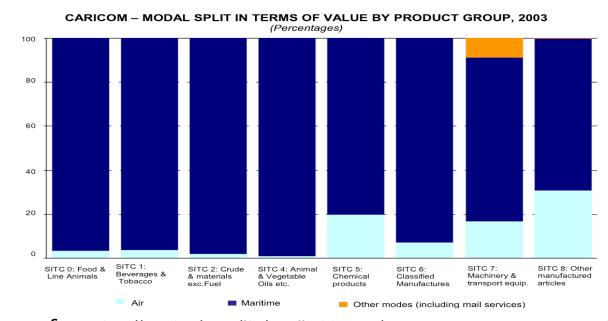
#### 3. MARINE METEOROLOGY

The conference discussed the question of training in marine meteorology and noted that a WMO requirement for the establishment of port meteorological offices to deal with shipping has not been implemented in the area. The function of port meteorological officers is to check instruments on ships and through liaison with ships' officers and shipping authorities to ensure that the meteorological observations along shipping routes are supplied to meteorological offices. In this context Barbados has sought and gained a fellowship to train a member of staff to undertake a course in marine meteorology. On successful completion of this course a port meteorological office will be established in Barbados.

1972

## Regional Marine-Ocean Governance Challenges

- Caribbean SIDS possess small land areas compared to their vast oceans areas;
- Many islands derive substantial socio-economic wealth and benefit from their marine ecosystems:
  - Food, mineral resources, cost-effective transportation of goods and services, tourism and recreation;
  - Fisheries account for up to 15% of protein intake in the Caribbean, and the fisheries sector is more vulnerable to climate change than in other regions.
- Marine environment also presents significant challenges that impact socio-economic development:
  - Elevated sea surface temperatures fuel tropical storms and contributes to coral bleaching that impacts coastal ecosystems;
  - Long term sea level rise is expected to enhance coastal flooding from storm surge and large swells and enhance salinization of coastal aquifers;
  - Marine algal blooms and sargassum seaweed at times inundate the marine ecosystem impacting beaches, air quality and marine water quality.

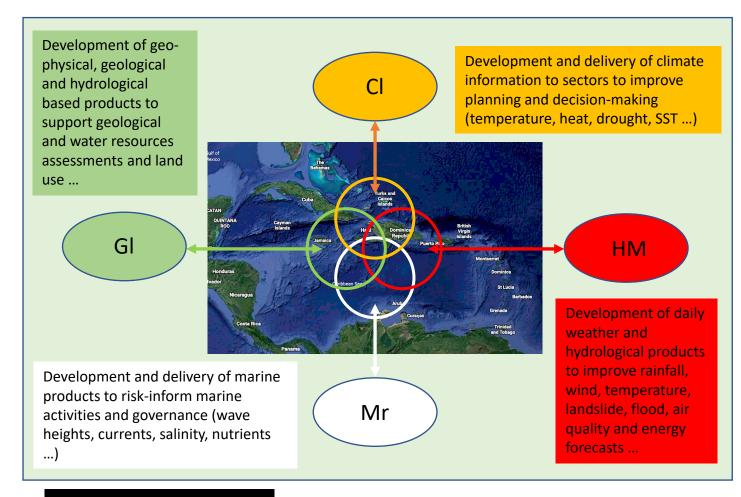


**Source:** https://unctad.org/system/files/non-official-document/cimem7\_2014\_C2\_Martime\_CARICOM\_en.pdf

Jamaica: Although detailed coastal zone management strategies are in place, they are made less effective by a lack of up-to-date, modern data. (Source Commonwealth Marine Economies Programme Funded by UK Government - Enabling safe and sustainable marine economies across Commonwealth Small Island Developing States – Jamaica Country review)

St. Vincent and the Grenadines: All of the data collected has been passed on to the Government of Saint Vincent and the Grenadines, and while some training on effective use of these datasets has been provided, challenges remain for managing, sharing and utilising these datasets. If this data cannot be fully understood, accessed and exploited by local stakeholders, its full value will not be realised. (Source Commonwealth Marine Economies Programme Funded by UK Government - Enabling safe and sustainable marine economies across Commonwealth Small Island Developing States – St. Vincent and the Grenadines Country review)

### Regional Resilience & Caribbean Multi-Hazard Early Warning Systems



### **Caribbean Natural Hazards**

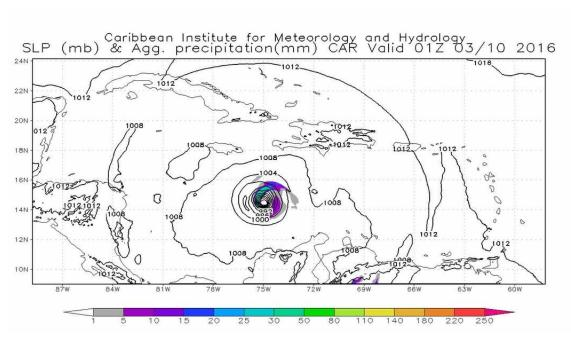
- Hydro-meteorological (HM)
- Climate (CI)
- Geological (GI)
- Marine (Mr)

CIMH Current Support to Caribbean MHEWS Integrative Framework for Climate Resilient Development

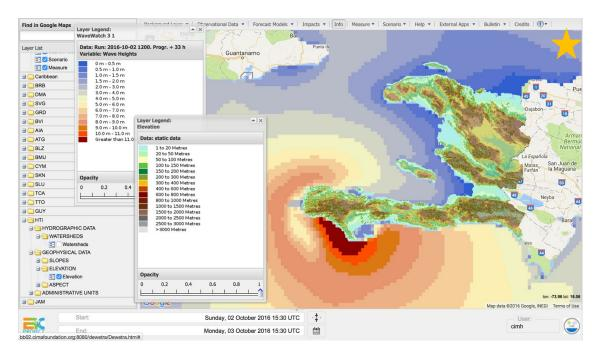
- Multi-hazard warning systems
  (MHEWS) are able to address
  multiple hazards and/or impacts of
  different type.
- Hazardous events may occur alone, simultaneously, cascading or cumulatively over time and space taking into account potential interrelated effects.
- MHEWS, IBF & Forecast-Based Finance

MHEWS Achievability requires (i) an advanced integrative framework, (ii) access to and development of new technologies and knowhow, (iii) development and nurturing of new skills and thinking, (iv) public, private and academic partnerships for innovation, entrepreneurship and finance and (v) DATA ACCESS!!!

### Caribbean MHEWS Integration – Haiti Example



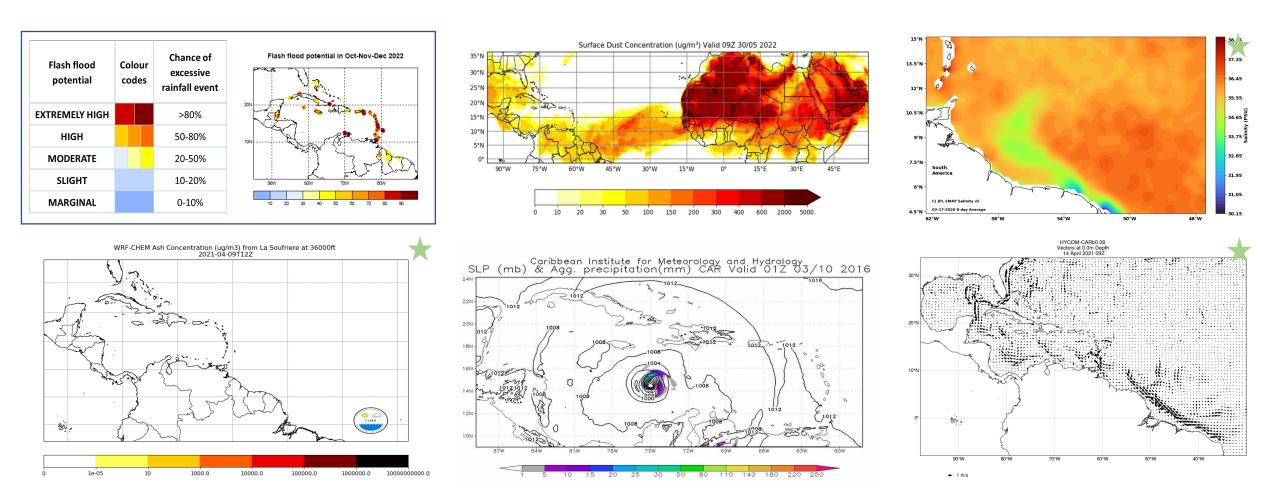
Rainfall prediction for Hurricane Matthew near Haiti [courtesy Caribbean Centre for Climate and Environmental Simulations (CCCES)]



Significant wave height prediction for Hurricane Matthew near Haiti [courtesy Caribbean Centre for Climate and Environmental Simulations (CCCES)]

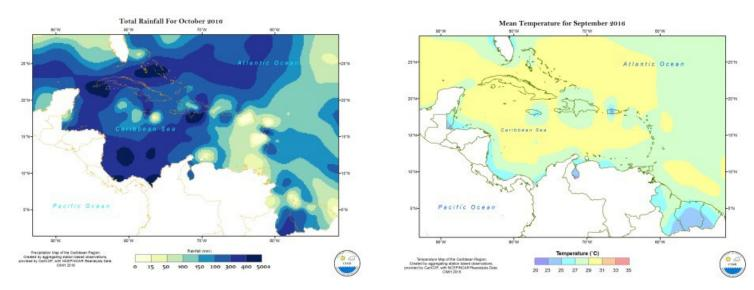
Prior to Hurricane Matthew impacting Haiti, the CIMH met with Eastern Caribbean Partner Development Group – Disaster Management to present its assessment of the likely impacts of the system on Haiti and options for accessing Haiti based on the scenarios assessed and presented. Access points through southern ports were considered low probability and risky.

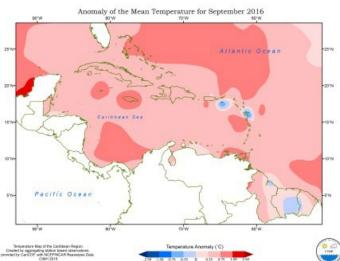
### Regional Resilience & Prediction Systems



Building capacity to assess and understand weather, climate, water, marine and geological related hazards and impacts to risk inform governance and decision-making

## Marine Supporting Products Offered by the Caribbean RCC





### Announcement

**BLEACHING POTENTIAL** HIGH IN THE COMING MONTHS IN THE BAHAMAS, GREATER ANTILLES AND THE LEEWARD ISLANDS DUE TO CONTINUED EL NIÑO







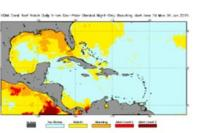
SUSCEPTIBILITY **BLEACHING UPDATE** (CLICK HERE) (CLICK HERE)

(CLICK HERE)




### Notable Observations

- > El Niño moderate in strength and intensifying.
- Southwestern Caribbean region already unusually warm with early bleaching watches and warnings.
- · Bleaching Warning issued for Florida.



#### **Current Global Conditions**

- Reports on extensive bleaching have come from the British Indian Ocean Territory, the Maldives, and western Indonesia in the Indian Ocean and from Kiribati in the Central Pacific.
- These observations are consistent with near-record high sea surface temperatures and with a moderate El Niño.



#### Alert Level Guide

Alert Level	Interpretation
No stress	No thermal stress
Watch	Low-level thermal stress
Warning	Thermal stress is accumulating
Alert level 1	Bleaching expected
Alert level 2	Widespread bleaching and some mortality expected

# Marine Products in the Online Caribbean Dewetra Platform



NOAA Bleach Area Alert







NOAA Sea Surface Temperatures



## **SAR/InSAR Modeling Applications**







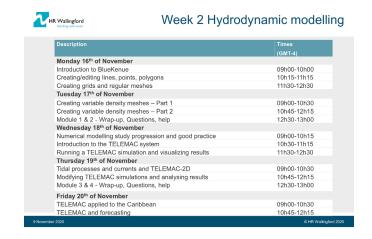
Sargassum monitoring and detection (CIMH 2019)

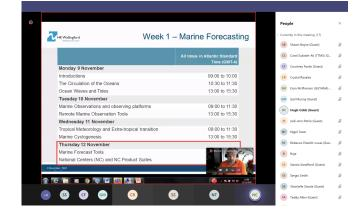
## **Building Regional Marine Forecaster Competency**


### Marine Forecaster Training (Online) – November 9 – 27, 2020





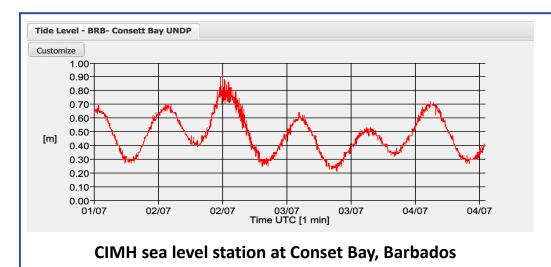




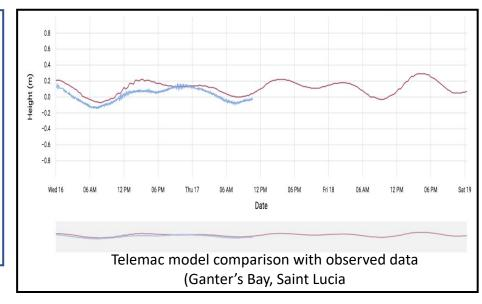




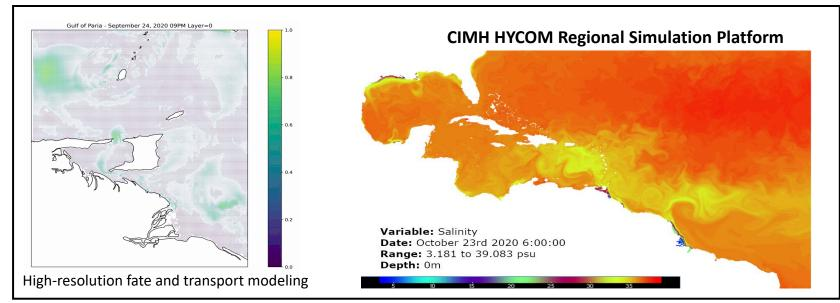
## Improving Caribbean Marine Ocean Governance: Observations to Support Science, Forecasting, Innovation, Decision-making & Policy











## Improving Caribbean Marine Ocean Governance: Building Regional Research and Development Capacity – EUREC4A-ATOMIC-OA

#### Research Vessels





Meteor (M, DE)

**Ocean Profiling** 

- ADCP (MSM.

- Multibeam Echo Sounder (MSM)

- Microstructure sonde (MSM) - X-band WaveRadar (MSM) - Upper ocean pCO2 (MSM)

- Gliders (A, M, MSM, RB) & Drifters (M, MSM, RB)

- Moving vessel profiler — towed buoy (MSM)

- Biology (Nitrogen Fixation, Amonia Oxidation M, MSM)

Ron Brown (RB, USA)

+ Barbados Defense Force ?

#### **Atmospheric Profiling**

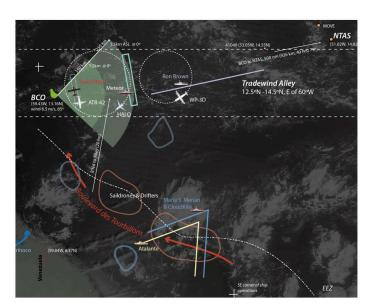
- UAS, Cloud-Kite or Quad Copters (M, MS Standard Ocn., incl. CTDs (A, M, MSM, RB) - W-band cloud radar (M, MSM, RB)
- Raman Lidear (M, MSM)
- Radio Sondes (A, M, MSM, RB)
- Microwave Radiometer (M MSM RR)
- Sun photometer (A. M. MSM) - Wind lidar (M, RB)

#### Near surface air measurements

- Standard Met (A, M, MSM, RB)
- Enthalpy and momentum eddy co-variance (M & RB)
- Isotopic Measurements (A, M, & RB)
- CO<sub>2</sub> fluxes (MSM)
- Disdrometer (M, MSM)
- Broadband SW & IR (M, MSM), Hyperspectral IR (RB)
- Aerosol (M, RB)
























































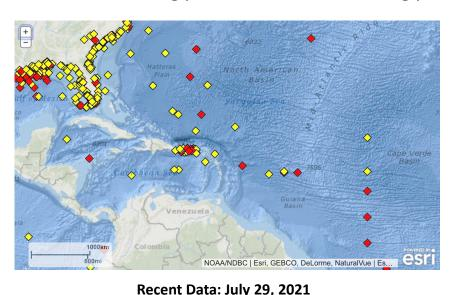


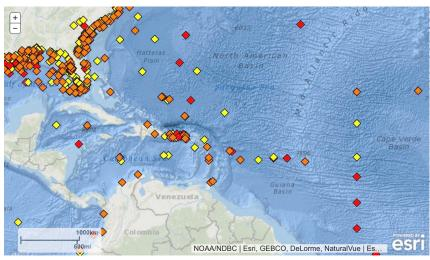
# Improving Caribbean Marine Ocean Governance: Data, Science & Innovation

• There is a strong regional need to improve marine ocean observation and prediction systems (meteorological, oceanography and quality/chemistry) to improve management, decision-making and governance by:

• <u>Significantly increasing in the number of in-situ observation and monitoring platforms required [deep sea and coastal buoys, coastal sea level stations, measurement of physical and chemical parameters];</u>

- Capacity building activities in national and regional institutions;
- Cooperation, coordination and coherence of strategies and activities among partners;
- Enhancing prediction and forecasting platforms across weather and climate time scales;





### **Partnerships**

- Caricom Institutions
  - CIMH, CMO HQ, CDEMA, CCCCC, CFRM, UWI, OECS Commission and NMHSs among others.
- Development Partners
  - CDB, IDB, WB, CCRIF, USDAID, NOAA, UN, EU, Environment and Climate Change Canada
- Stations with recent data
- Stations with historical data only
- Stations with no data in last 8 hours (24 hours for tsunami stations)
- Tsunami station in event mode (within previous 24 hours)

### **Enhancing Regional Marine Observations**

- During the next two years starting in 2023, the CIMH will be working the regional development partners to enhance the number of near-shore continuous marine observations across the region:
  - The current plan is to procure approximately 48 buoys to be installed around in the waters of Member States of Caribbean Meteorological Organization:
    - Buoys are to be jointly maintained by the CIMH and the Member States;
    - Data will be provided free of charge to governments and the academic community;
    - CIMH will develop products and services from the data collected;
    - Data collected will be used to enhance local and regional marine models.
  - Enhance coastal monitoring through the deployment of additional sea-level monitoring stations (increase the number of Conset Bay types stations across the Caribbean):
    - Accurate, low cost and easy to maintain;
    - Low cost data transmission.

## **Thank You**