

unesco

Intergovernmental Oceanographic Commission

Supporting Tsunami Ready in the NWIO

RWG NWIO 30 May 2023

Ardito M. KODIJAT

Disaster Risk Reduction and Tsunami Information Unit UNESCO Office Jakarta Indian Ocean Tsunami Information Centre of IOC-UNSCO <u>a.kodijat@unesco.org</u>




Commission



Manual and Guides

Manual and Guide No 58



https://oceanexpert.org/d ownloadFile/50068

https://unesdoc.unesco.org/ark:/ 48223/pf0000256552

Manual and Guide No 74

	74
unesco	
Intergovernmental Oceanographic Commission	
	idelines for the Tsunami nition Programme
Iteray Iterog	

Manual and Guide No 76









Intergovernmental Oceanographic Commission Indian Ocean Tsunami Information Centre

Manual and Guide No 82



https://unesdoc.unesco.org/ark:/48223/pf000037 3019?posInSet=17&queryId=947ca611-1880-4ded-bb5a-4bd61c93c161

Manual and Guide No 86



Multi-annual community tsunami exercise programme: guidelines for the tsunami and other coastal hazards warning system for the Caribbean and Adjacent Regions

https://unesdoc.unesco.org/ark:/48223/pf0 000380540.locale=en



Use of the Tsunami Ready logo would need to request the approval from UNESCO/IOC Tsunami Unit. Please contact: <u>ioc-</u> <u>tsu@unesco.org</u> for permission.

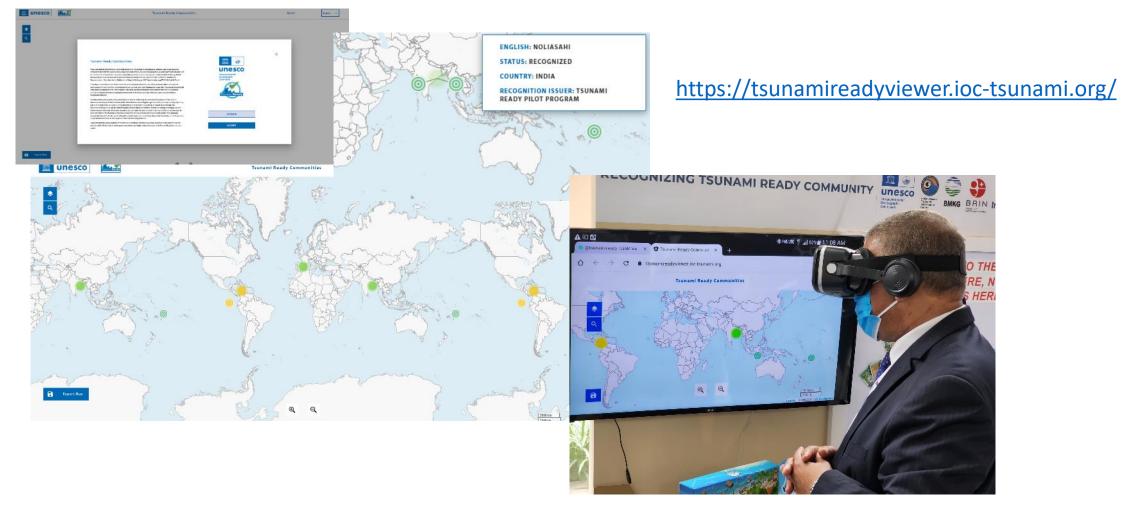
https://unesdoc.unesco.org/ark:/48223/pf 0000380936





Intergovernmental Oceanographic Commission Indian Ocean Tsunami Information Centre

Global Tsunami Ready Map







Intergovernmental Oceanographic Commission Indian Ocean Tsunami Information Centre

Tsunami Ready Website



http://itic.ioc-unesco.org/index.php?option=com_content&view=category&id=2234&Itemid=2758





Intergovernmental Oceanographic Commission Indian Ocean Tsunami Information Centre








Intergovernmental Oceanographic Commission

Indian Ocean Tsunami Information Centre



Tsunami Ready Game





Could be played in different levels

- 1. Beginner (<u>+</u> 1 hour)
- 2. Middle (<u>+</u> 2 hours)
- 3. Advanced (\geq 2 hours)

Cards 375 (+ 300 questions, 75 instructions)



To introduce the 12 Tsunami Ready Indicators to the stakeholders (12 + years)






Intergovernmental Oceanographic Commission

Indian Ocean Tsunami Information Centre

Tsunami Ready Videos

Story line:



Following the journey of Azam, Azizah, and Adam in building their Village "Nami" to be a Tsunami Ready Community based on UNESCO-IOC Tsunami Ready Indicators



Episode 7 out of 14 Public Awareness and Education Resources

▶ ▶ ● 0:11 / 5:07

Video 1: Tsunami Ready (an introduction) <u>+</u> 7:10 minutes
Video 2: Tsunami Hazard for Tsunami Ready Community <u>+</u> 8:02 minutes
Video 3: Knowing people at risk of tsunami <u>+</u> 4:48 minutes
Video 4: Resource and capacity for Tsunami Ready Community <u>+</u> 6:57 minutes
Video 5: Public Tsunami Information in Community <u>+</u> 5:32 minutes
Video 6: Tsunami Evacuation Map for the community <u>+</u> 5:15 minutes
Video 7: Public Awareness and Education Resources <u>+</u> 5:07 minutes
Video 8: Outreach Activities in Tsunami Ready Community <u>+</u> 4:39 minutes
Video 9: Community Tsunami Exercise <u>+</u> 6:49 minutes
Video 10: Community Tsunami Emergency Operation Plan <u>+</u> 5:28 minutes
Video 11: Building Capacity in community for Emergency Response <u>+</u> 7:50 minutes
Video 12: Linking the Community to the Tsunami Warning Chain <u>+</u> 4:40 minutes
Video 13: Providing warning to the community <u>+</u> 5:27 minutes
Video 14: Getting Tsunami Ready Recognition <u>+</u> 6:50 minutes

IOTIC YouTube Channel: <u>https://www.youtube.com/channel/UCFSPN4dJXOvFrMIkmlQdumQ</u> Playlist: <u>https://www.youtube.com/playlist?list=PLDzuUvIHTe3BLFcgDGXOAkwcCdTQ6VngH</u>



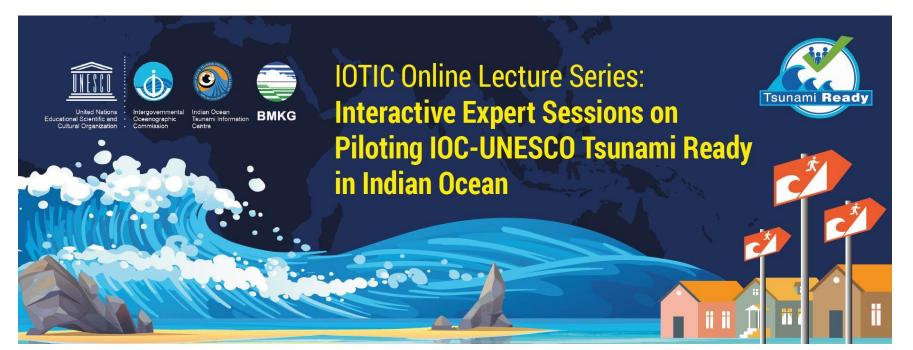


Intergovernmental Oceanographic Commission

Indian Ocean Tsunami Information Centre

Tsunami Ready Online Lecture Series

Tsunami Ready Online Lecture Series Recording



FB IOTIC: https://www.facebook.com/iotsunamiIG IOTIC: https://www.instagram.com/iotsunami/YouTube IOTIC: https://www.youtube.com/user/iotsunamiTwitter IOTIC: https://twitter.com/iotsunami





Intergovernmental Oceanographic Commission

Indian Ocean Tsunami Information Centre

OceanTeacher Global Acade

Tsunami Ready Courses (available in 2023/2024)

		Introduction to Tsunami Ready and the Indicators	Implementing Tsunami Ready	Facilitating Tsunami Ready	
es of modules	Tsunami Ready for Officials and Programme Implementors	4 x lectures 4 x 45 minutes			
	Tsunami Ready for Community	4 x lectures 4 x 45 minutes	2 x lectures 2 x 45 minutes		
3 lypes of	Tsunami Ready for Facilitators	4 x lectures 4 x 45 minutes	2 x lectures 2 x 45 minutes	4 x lectures 4 x 60 minutes	

3 Types of modules

Course 1 Introduction to Tsunami Ready & the Indicators Course 2 Implementing Tsunami Ready

Course 3 Facilitating Tsunami Ready

- What is Tsunami Ready
- Why is it important
- What is the benefit of implementing TR
- What are the indicators
- Why are these indicators
- What do community do to start to implement TR
- Who are the stakeholder and the technical organization
- How to approach the organizations
- What does each of these indicator means and the relation of each indicators
- How to work on each of the Indicators

Module 1 Tsunami Ready for Officials and Programme Implementors (1 Course)

Module 2 Tsunami Ready for Community (2 Courses)

Module 3 Tsunami Ready for Facilitators (3 Courses) The training is targeted for Government Officials (i.e. from National or Local Disaster Management Offices, National Tsunami Warning Centres, Gov Institutions) and Programme / Project planner and implementor (Donors, Funding agencies), etc.

The training is targeted for Community leaders, Non-Governmental Organizations (NGOs), Civil Society Organizations (CSOs), Academics and Scientists, Community members, Private, Business, etc.

The training is targeted for Disaster Risk Reduction Facilitators for Disaster risk reduction workers and volunteers who are interested in assisting the community in capacity building for tsunami preparedness, etc.





Intergovernmental Oceanographic Commission

Tsunami Ready Links



Indian Ocean Tsunami Information Centre

Tsunami Ready Supports



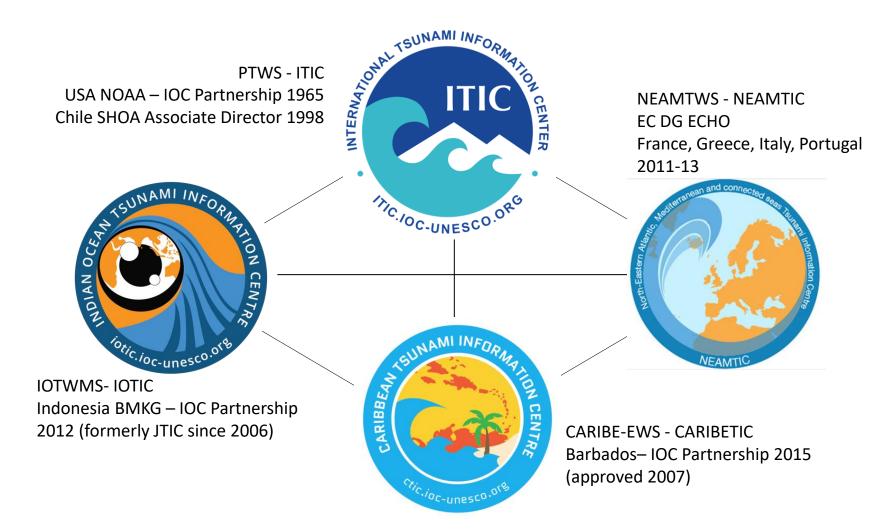


Intergovernmental Oceanographic Commission

Indian Ocean Tsunami Information Centre

Tsunami Information Centers

TIC to advocate, facilitate, guide, and support the member states in the Tsunami Ready Implementation through trainings, workshops, or capacity building as needed (regional and/or national).



Tsunami Ready Supports





Intergovernmental Oceanographic Commission Indian Ocean Tsunami Information Centre



Tsunami Ready Supports Field Verification of a Tsunami Ready Community





Intergovernmental Oceanographic Commission

Indian Ocean Tsunami Information Centre

Lolong Belanti Village

	Location	Padang, West Sumatera - Indonesia	
	Population	6.515 (daytime <u>+</u> 2.000)	
Lolong Belanti Village	lation in Inundated Area	6.515 (daytime <u>+</u> 2.000)	Challenges
	Administrative Level	Village (<u>Kelurahan</u>)	• The entire village is
of Cost pages travel on regulation data August, Proc.	Implement 12 Indicator	2022	under inundated area.
	nami Ready Recognition	2022	Need to rely on
Over Anteresting PREPAREDNESS INDICATORS	Characteristics	Urban	Vertical Evacuation
Instantion and them using it will be the part fields as the start of the fields the start of the	Village DRR	KSB Langit	Limited Tsunami
Image: Notes of the second	 Best Practic Interesting Developme Door to door out activity for aware and preparedness Local awareness, preparedness, ar education materia School preparedness 	 Key Success Factors Strong leadership (government, NGO, and Community member). Strong vertical support from the local government (Pemda, BPBD). Strong local NGO (KOGAMI) engagements. Strong support from BMKG (Jakarta and Station Office). 	 Limited Tsunami Evacuation Shelter. Education facilities with students from outside of the village

Tsunami Ready Supports



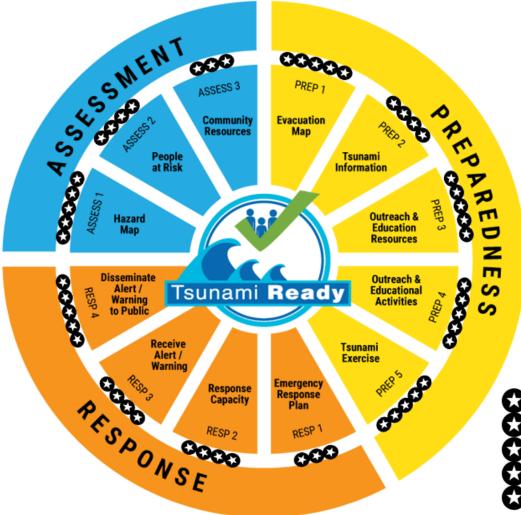


Tsunami Information

Centre

Intergovernmental Oceanographic Commission

Lolong Belanti Village





- include the workflow and SOP for community selfevacuation protocol.
- To improve the response capacity especially in evacuation procedure and management.
- To identify the number of students of the educational facilities in the village.
- To increase the number and renew the tsunami route signs and tsunami information boards
- To include the agree designated Tsunami Evacuation Shelter that is located outside the village in the tsunami evacuation plan.
- To continue outreach and education activities especially for students from outside the village studying in the schools / university located in the village

🗙 Not available

Major Improvement Improvement in 1 year Small Improvement To Be Maintained





Ardito Kodijat a.kodijat@unesco.org

IOC/UNESCO Indian Ocean Tsunami Information Centre IOTIC-BMKG Programme Office UNESCO Office Jakarta