

# unesco

Intergovernmental Oceanographic Commission

# **ICG/CARIBE-EWS-XVI**

### 32nd IOC Assembly

Gérard Métayer ICG/CARIBE-EWS Chair June 23, 2023

#### **ICG/CARIBE-EWS-XVI** meeting





Costa Rica, 25-28 April, 2023 19/48 MS and Territories 4 observers

Next Meeting May 6-10, 2024: USVI ? Country nomination open

### New officers elected



Chair Gérard Métayer (Haiti)

Vice Chairs Regina Browne (USVI)

Marie-Noëlle Raveau (France-Martinique)

Anthony Murillo (Costa Rica)





#### **Reports from some Member States and Territories**

Barbados, Colombia, Costa Rica, Dominica, France, Guatemala, Mexico, Nicaragua, Panama, Saint Lucia, Saint Vincent and Grenadines, USA, Venezuela.

#### Communication and alert mechanisms. SOPs and country protocols

Re-Alignment of Working Groups. New UNESCO/IOC Tsunami Ready guidelines

Ocean Decade Tsunami Program. Current and future projects

Caribe Wave exercises. Implementation Plan. Recommendations to IOC

#### Working Groups Re-Alignment/Task Team

•

•

•

•



#### Working Groups Re-Alignment/Task Team



#### **Re-Alignment with Ocean Decade and Sendai Action Framework**

- WG 1: Risk Knowledge
- WG 2: Tsunami Detection, Analysis and Forecasting

Subgroup	Tsunami Source Detection, ID and Characterization
Subgroup	Tsunami Wave Detection (Sea Level)
Subgroup	Tsunami Forecasting

- WG 3: Warning Dissemination and Communication
- WG 4: Preparedness, Response Capabilities and Resilience

Subgroup	Preparedness and Response Capabilities
Subgroup	Tsunami Ready
Subgroup	Mitigation

#### • TT CARIBE WAVE



# **Tsunami Service Providers**

Pacific Tsunami Warning Center (PTWC)

•

•

•



# **Tsunami Service Providers**

Central AmericaTsunami Advisory Center (CATAC)

•

•

•

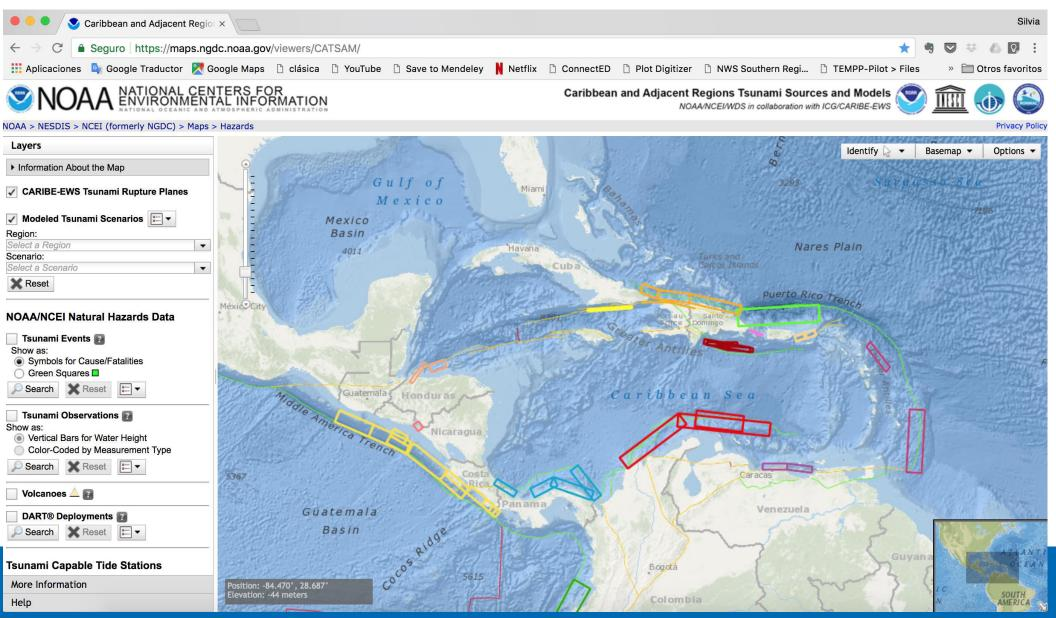
•

### Caribbean Tsunami Information Center (CTIC)



- •
- •
- •

### CATSAM: Caribbean and Adjacent regions Tsunami Sources And Models

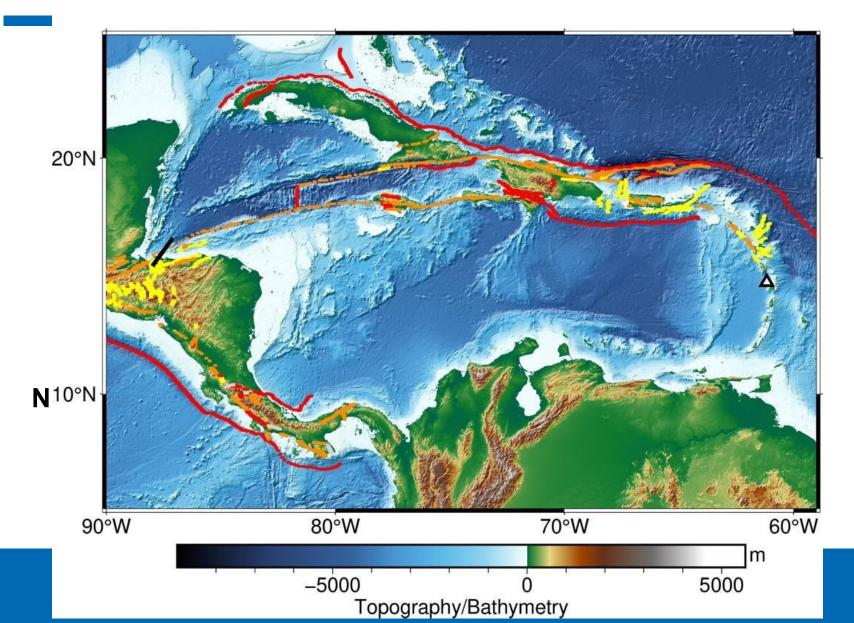




Intergovernmental Oceanographic Commission

### **CARIBE WAVE 23**

**CARIBE WAVE 23** 





- March 23, 2023 14:00 UTC
- 2 scenarios
  - $_{\circ}\,$  Honduras Gulf
  - Mount Pelee eruption
- 720,000 people participated



### CARIBE WAVE 24

- March 21, 2024 15:00 UTC
- 2 scenarios
- Puerto Rico Trench
- 1882 North Panama Deformed Belt

2 Possible Scenarios

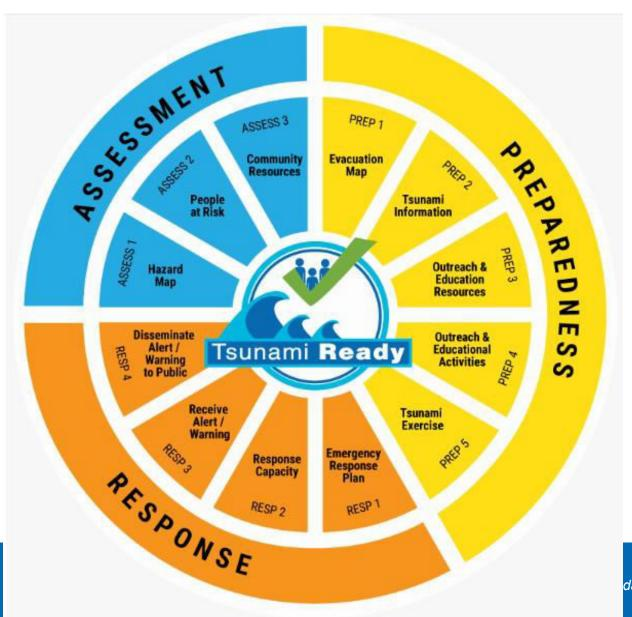
CARIBE WAVE 25

- 1692 Jamaica Scenario
- 1755 Lisbon Scenario

### UNESCO IOC TSUNAMI READY RECOGNITION PROGRAMME Established in 2022



Commission



dard Guidelines for the Tsunami Ready Recognition Program, UNESCO IOC TS 74



Tsunami Ready Member States, Territories and Communities in the Caribbean, Central America, Mexico and Adjacent Regions



17 countries and territories have/implementing Tsunami Ready

15 UNESCO/IOC Tsunami Ready Communities/Countries/Territories

9 UNESCO/IOC Tsunami Ready Communities in Progress

49 US TsunamiReady communities in Puerto Rico and USVI


Legend (as of August 2022) US TsunamiReady® Community UNESCO/IOC Tsunami Ready Pilot **December Unesco** Intergovernmental Oceanographic Commission



**OCEAN DECADE TSUNAMI PROGRAMME** Seeking Major Advances in SCIENCE and PREPAREDNESS



## **OCEAN DECADE TSUNAMI PROGRAMME:**



### THE MAIN SOCIAL OUTCOME

то маке **100%** 

### OF COMMUNITIES AT RISK OF TSUNAMI PREPARED FOR AND RESILIENT TO TSUNAMIS

<sup>ву</sup> 2030



# THANK YOU