Tsunami Training Country Report for Tuvalu

Tuvalu Meteorological Service

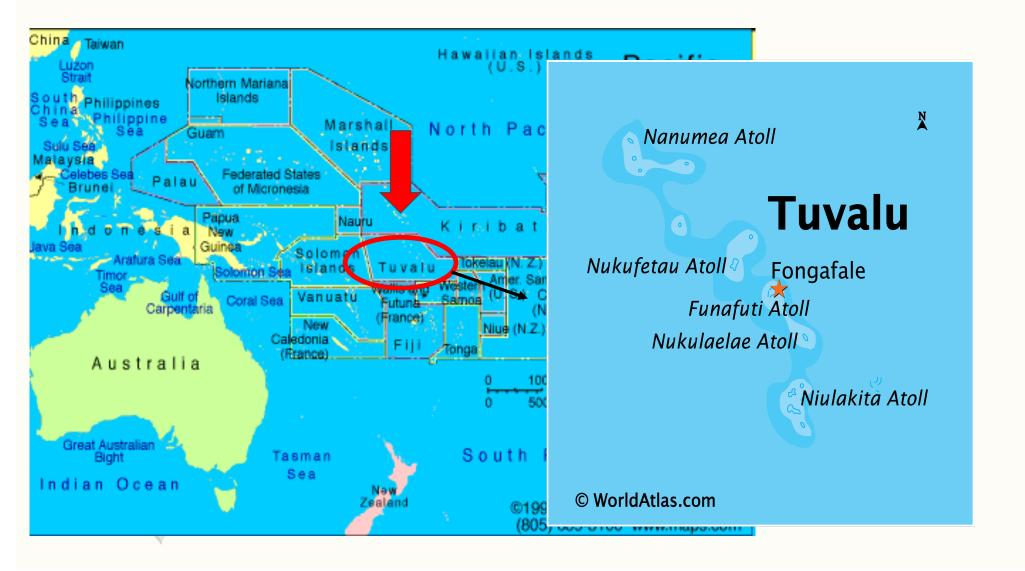
Limoni Mativa Senior Forecaster



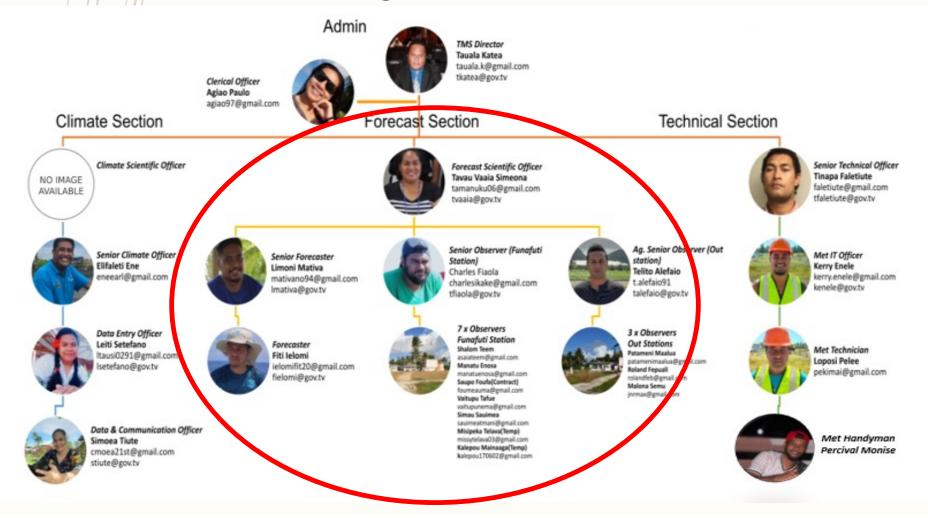


Content

- Background
- Available data and tools
- Tsunami SOPs
- Dissemination

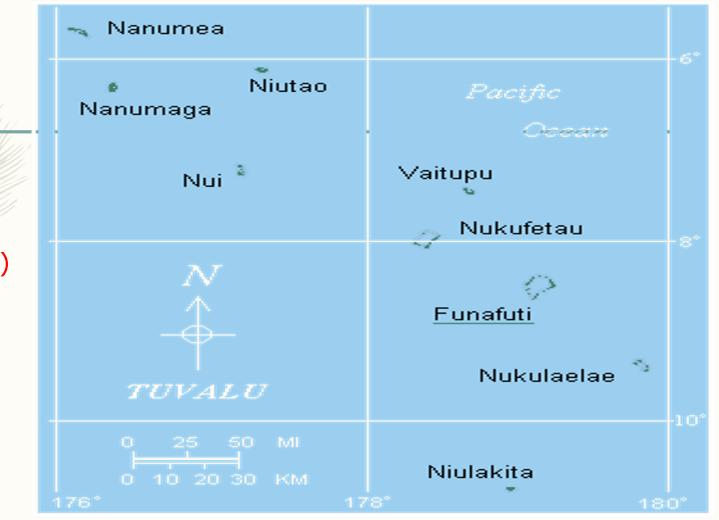


Tuvalu Meteorological Service

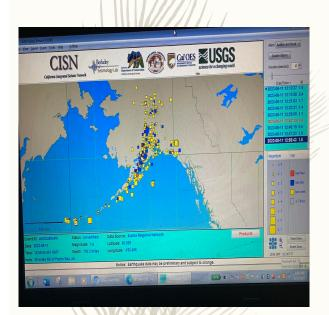


Existing observation system network

- Nanumaga
 Nanumaga
 Niutao
 Nui
 Vaitupu
 Nukufetau
 Funafuti (Capital)
 Nukulaelae
 Niulakita
 - 1 tide gauge
 - 1 seismic station
 - 4 synoptic stations



Available tools & data



CISN (USGS)

NOAA / National Weather Service U.S. Tsunami Warning System Organization 🔍 NWS 🔍 Ali NOAA Enne News No Tsunami Warning, Advisory, Watch, or Threat Earthquake: Magnitude: 4.4 Origin Time: 8/11/2023, 7:17:18 AM Depth: 4 mi. Lat: 35.8° N Lon: 120.6° W Location: 75 miles SW of Fresno, California Default Vie esr aming Advisory Watch Map FAQ U.S / Canada More earthquake inform ious 40 Tsunami Messages Depthe Late Lon (Origin Time Mag e Select Resource 🗸 35.8° N 120.6 select Resource V

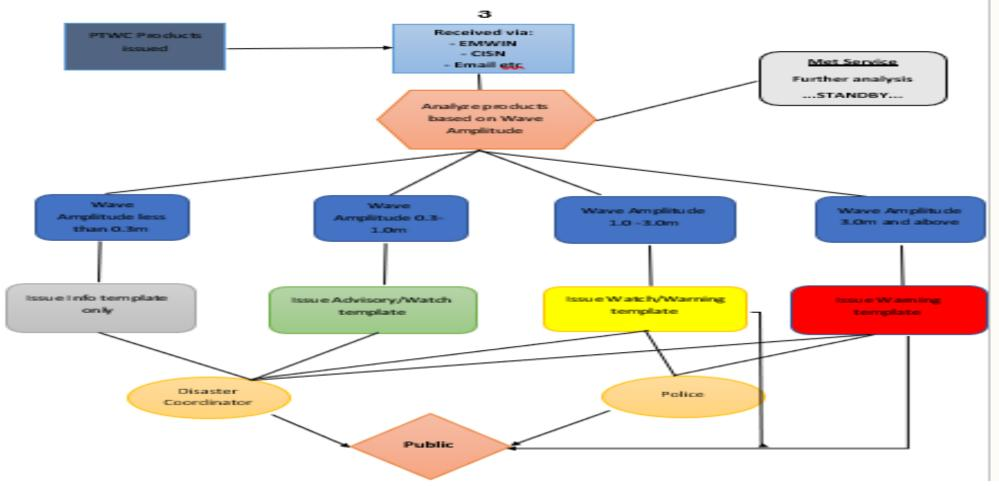


PTWC website

Tide gauge data (Observation

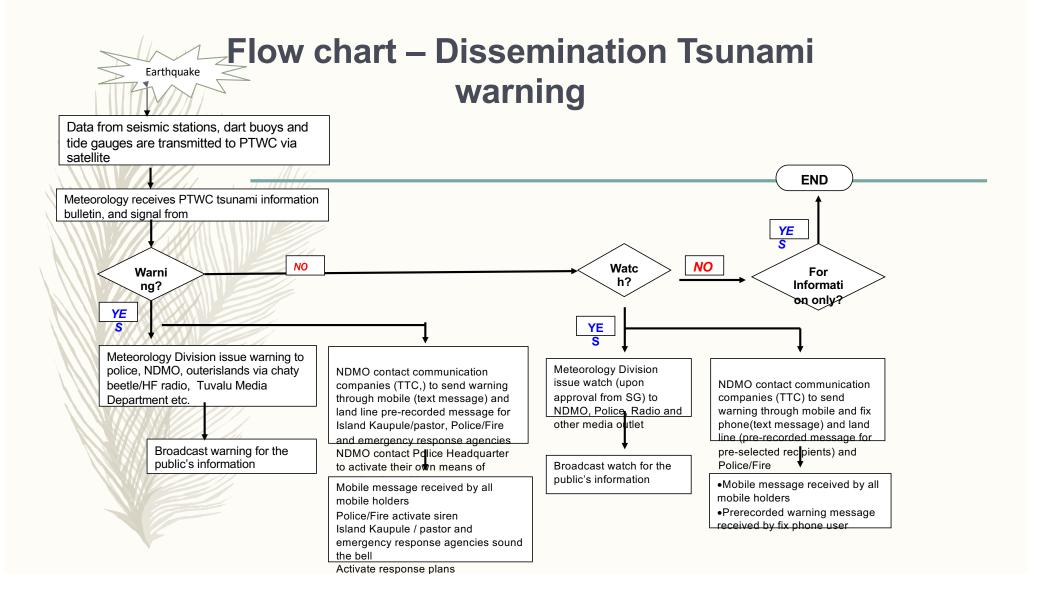
Tsunami warning

TUVALU METEOROLOGICAL SERVICE STANDARD OPERATING PROCEDURES TSUNAMI MESSAGE FLOWCHART



TIME min after EQ	OBSERVATION	ACTION PTWC	ACTION TMS	ACTION NDMO/SecGov	Media	Police	Telecom	Other
0	Earthquake occur							
1-5	Seismic Alarm triggers		Receives info EMWIN/CISN and emails					
5-10	Tsunami threat might observe	PTWC Msg 1	Analysis EQ & text Msg 1					
10-30	More EQ data collected & being analysis	PTWC Msg 2 Forecast	Analysis EQ & text Msg 2 Issue decision	Receive decision	Live broadcast warnings – NDMO	Set fire truck siren alarming the public	Send out txt msg to all subscribers	Red Cross relay warning via Sat phones to all RC reps
30-60	Tsunami confirmed	PTWC Msg 3 SL obs	Confirm threat areas and update NDC	Call up NDC all meet in NCC	Live broadcast warnings - NDMO	Set fire truck siren alarming the public	Send out txt msg to all subscribers	-
1-3+ hrs		PTWC Msg 4+ SL obs	Monitor and report tsunami updates to NDC	NDC decision making on threat zones and evacuation plan/sites	Live broadcast updates - NDMO	Assist on evacuation	Send out txt updates to all subscribers	PWD assist threat zones with evacuation
3-8+ hrs		PTWC Msg 5+ Last Message	Analyze Msg receive till warning cancellation	Planning, reporting & updates casualty	Live broadcast updates - NDMO	Assist on evacuation	Send out updates to all subscribers	PWD assist threat zones with evacuation
3+ hrs	Safe to Return		Cancel the warning	Give the All-Clear msg	Live broadcast warning cancellation & all clear - NDMO		Send out updates to all subscribers	

TSUNAMI ACTION TIME LINE



Gaps & future needs

Poor connectivity - Low bandwidth \rightarrow : Using Government WiFi when the internet is down.

Transportation

- Refresher training for EWS operators on outer islands.
- Install tide gauges on outstations
- Capability to prepare and deliver high-quality early warnings system (Earthquake and Tsunami
- Training opportunities specifically on the Tsunami Model interpretation!
- Tsunami Signboard
- Siren Alert system

Fakafetai lasi