WMO as co-sponsor of GOOS

Albert Fischer, Director, WIGOS Branch, Infrastructure Department, WMO with input from many colleagues

13th GOOS Steering Committee 14 April 2024, Barcelona, Spain



WMO Strategic Plan 2024-2027

VISION 2030

By 2030, we see a world where all nations, especially the most vulnerable, are more **resilient** to the socioeconomic consequences of **extreme weather**, **climate**, **water and other environmental events**; and underpin their sustainable development through the **best possible services**, whether over land, at sea or in the air

MISSION

To facilitate worldwide cooperation on monitoring and predicting changes in weather, climate, water and other environmental conditions through the exchange of data, information and services, standardization, application, research and training.

LONG-TERM GOALS

1 Services

Better serve societal needs

1 Infrastructure



Enhance Earth system observations and predictions

3 Science & Innovations

ance targeted

Advance targeted research

4 Member Services



Close the capacity gap

5 Smart Organization



Strategic realignment of structure and programmes

STRATEGIC OBJECTIVES

- National multi-hazard early warning/alert systems
- **Climate** information and services
- · Hydrological services
- Decision-supporting weather information and services
- Address global risks associated with irreversible changes in the cryosphere

- Optimize observation data acquisition
- Improve access to, exchange and management of Earth system observation data and products
- Enable access and use of numerical analysis and prediction products

- Advance scientific knowledge of the Earth system
- Enhance science-for-service value chain to improve predictive capabilities
- Advance policy-relevant science
- Enable developing countries to provide and utilize essential weather, climate, hydrological and related environmental services
- Develop and sustain core competencies and expertise
- Scale up partnerships

- Optimize WMO constituent body structure
- Nurture WMO strategic partnerships
- Advance equal, effective and inclusive participation
- Environmental sustainability

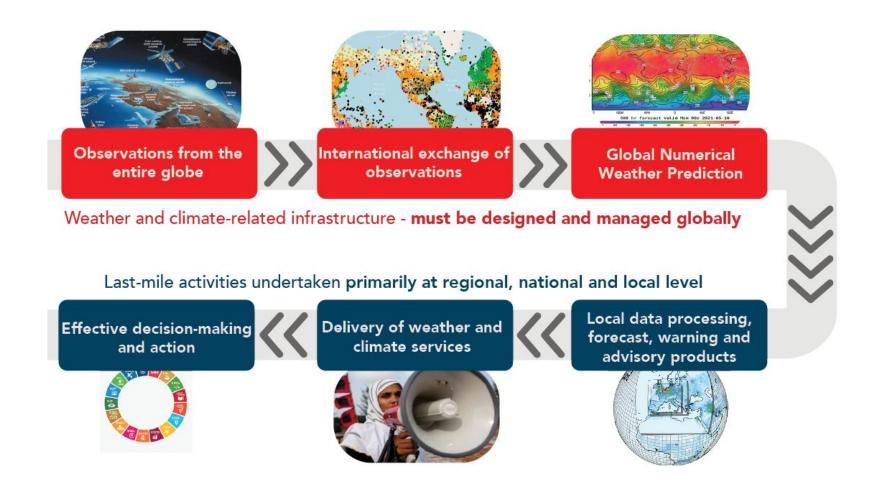


Secretary-General's priorities



Celeste Saulo, WMO SG

Successful application of weather and climate services depend on a functioning meteorological value chain



Ocean observations and prediction (coupled or not) are used in a wide variety of weather, climate, and marine services as well as research and assessment

GOOS already well partnered with WMO observation, data exchange activities

Weather, climate, water applications

Drivers of an Earth System approach









space-based

Atmosphere

Hydrology

Cryosphere

Ocean

Terrestrial

Space weather

surface-based

Lifting GOOS from all co-sponsors





G005

WM

Lifting GOOS from all co-sponsors



Photos: Various authors, WMO Calendar Competition

Ocean Climat e Nexus Acidification Carbon **Impacts** Solutions

Ocean
Health
Sustainable
Development
Conservation
Restoration
Planning

Ocean-related hazard

Ocean econom y

Transform

change for people & nature
Climate
Nature & biodiversity loss
Pollution & waste

Science for sustainabili ty

G005

IOC/UNESCO and the Ocean Decade

UNE P

IS C

7

WMO Regulatory material: significance of Manuals and Guides



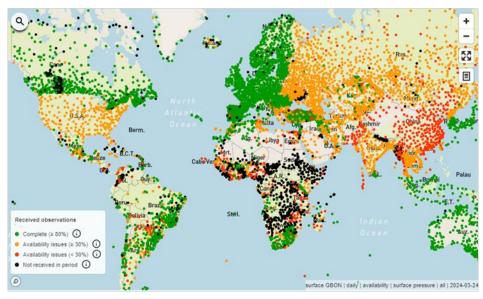
Manual → specifies the obligations of Members



Guide → provides guidance material to regulations

Manual on WIGOS

- a) <u>specifies</u> the implementation and operation of WIGOS;
- b) facilitates cooperation in observations among Members;
- c) ensures adequate uniformity and standardization in a & b



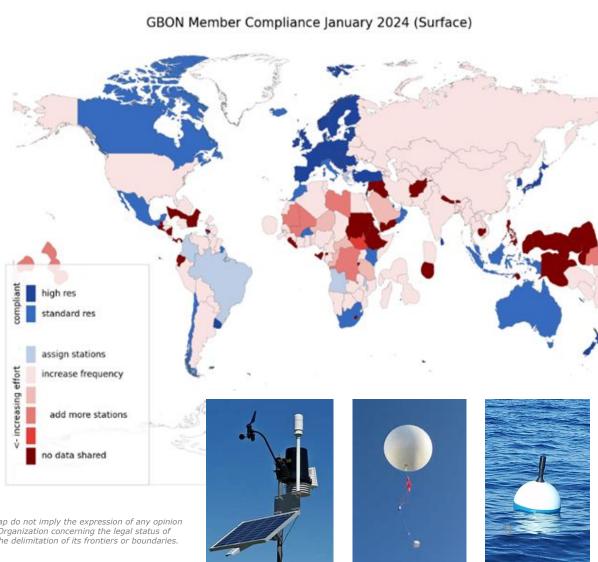
Guide to WIGOS <u>explains</u> and <u>describes</u> WIGOS practices, procedures and specifications and aims to assist the technical and administrative staff



Global Basic Observing Network (GBON)

A global public good for improved weather prediction and climate reanalysis

- Worsening gaps in the basic surface-based observations that keep weather predictions on track - full implementation estimated to bring USD 5 billion in annual benefits
- Members in 2021 accepted obligation to take and share GBON observations at minimum horizontal and time resolution
 - Surface land at 200 km, hourly
 - Upper air over land at 500 km, 2x daily
 - Surface marine in EEZ at 500 km, hourly
- WMO co-created the Systematic Observations
 Financing Facility (SOFF) to help Members meet
 that GBON obligation, with priority on support to
 LDCs and SIDS



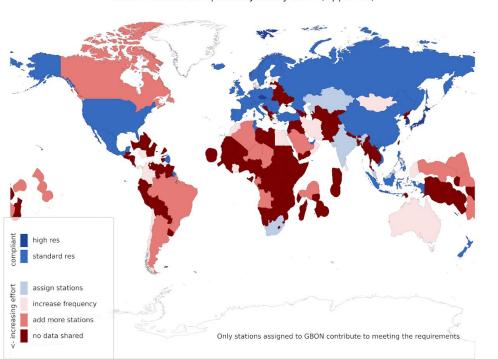
The designations employed and the presentation of material on this map do not imply the expression of any opinion whatsoever on the part of the Secretariat of the World Meteorological Organization concerning the legal status of any country, territory, city or area or of its authorities, or concerning the delimitation of its frontiers or boundaries.



Systematic Observations Financing Facility

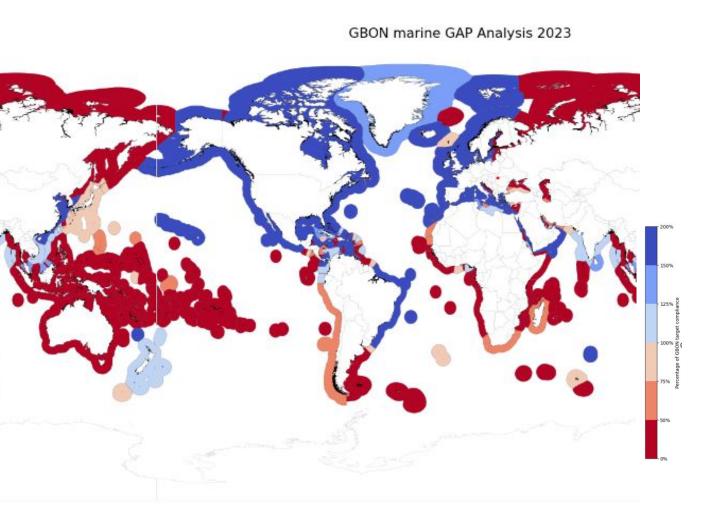


GBON Member Compliance January 2024 (Upper-air)



- SOFF provides long-term technical and grant-based financial assistance to enable countries to acquire and internationally exchange GBON observations
- It focuses on the **sustainability of investments**by providing **open-ended result-based finance**upon **verification of data sharing** through
 WMO Tools
- SOFF prioritizes Small Island Developing States (SIDS) and Least Developed Countries (LDCs) to close the largest data gaps
- Fast-moving: 83 \$million raised, 60 countries approved for readiness funding, 11 countries in investment phase

WIGOS Guide: surface marine observations in EEZ



- calculation of GBON targets for marine Exclusive Economic Zones, based on all platforms reporting within EEZ – global gap 465
- no need to formally assign surface marine observations to GBON – all obs considered
- All observations "domestic" or "foreign" are counted
 - Might be variable in time, make planning more complex
 - in context of SOFF, potentially reduces GBON marine gap
 - But, reflects reality of the observations available, and the non-exclusive responsibility for observations in EEZ
- Best value monitoring platform for GBON variables are surface drifters and ships, but these drift – could drive to more fixed platforms (more expensive, requiring more technical capacity, exposed to vandalism) – but these may also have greater local value

8.1(4) GBON: implementation and expansion including SOFF, metadata and tools

1. Executive Council recommendation:

- Encouraging Member compliance,
- Urging Members to consider of financial contributions to SOFF,
- Invitation to SOFF Steering Committee to consider expansion to marine GBON in EEZ,
- Invitation to SOFF SC to develop mechanism for Member feedback jointly to INFCOM & SOFF.

2. GBON Expansion

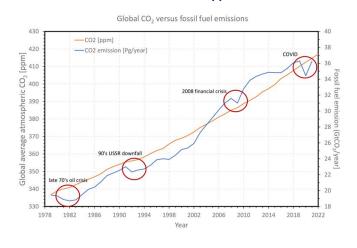
- Continued work on hydrological variables,
- Within present scope of GBON (global numerical weather prediction) for different domains and in cooperation with Global Climate Observing System / climate reanalysis,
- Considering climate monitoring application areas, in cooperation with Global Greenhouse Gas Watch.

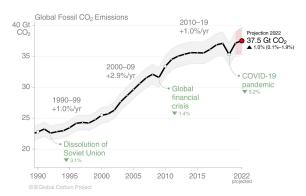
GBON metadata

- Request SC-ON to examine WIGOS Metadata Standard and WIGOS Information Resource tools based on Member needs and feedback,
- Report back to INFCOM-4 on implications and costs of associated changes.

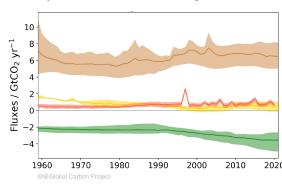
Global Greenhouse Gas Watch (G3W)

From research efforts to a more integrated global system





Components of land-use change emissions

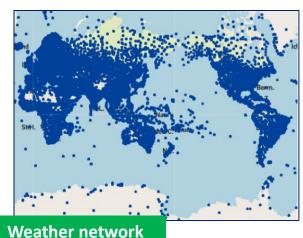


Research efforts have provided much insight, but cannot guarantee sustained

modeling and data assimilation and do not lead to near-real time exchange of

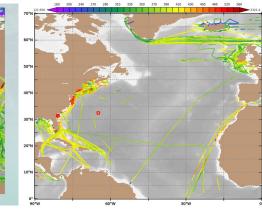
funding, cannot deploy a truly global observing system, fund operational

"We do not yet have an integrated global system that operates the way weather prediction and climate analysis is done."



METEOROLOGICAL

Ground-based



GAW Greenhouse Gas

network

SOCAT PCO2; all data since 1970

N Atlanctic 2018

Global Greenhouse Gas Watch (G3W)

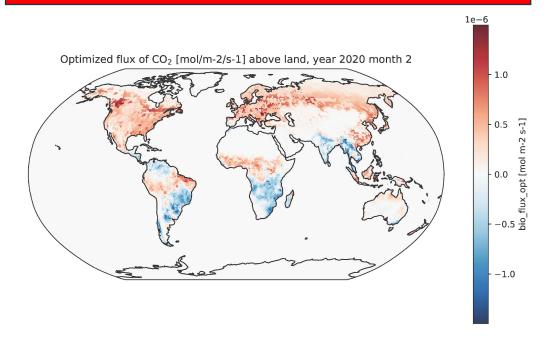
Following the approved Cg-19 (2023) concept note

The G3W routine and sustained output include:

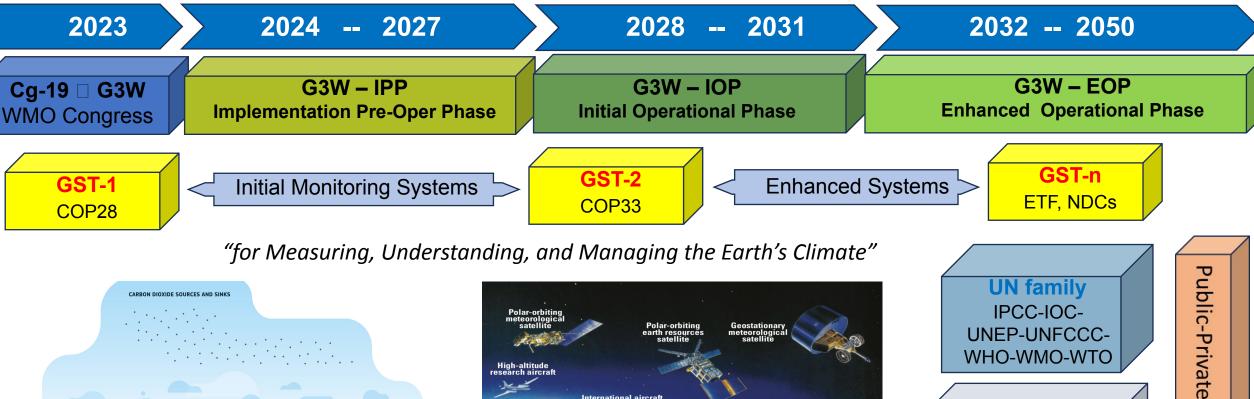
- Monthly CO₂ and CH₄ net fluxes between the Earth surface and the atmosphere with 1x1 degree horizontal resolution delivered with a maximum delay of one month
- 3D fields of atmospheric CO₂ and CH₄ abundance with hourly resolution and the latency to be defined through user requirements and further consultation (tentatively on the order of a few days).
- N₂O abundances and net fluxes with resolution and latency still to be defined.

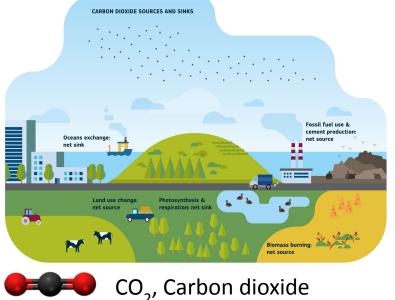


G3W support comes from global modelling centers (similar to World NWP Center)

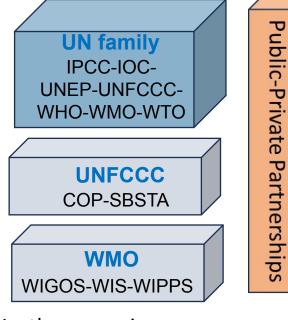


Initial configuration has been agreed through the technical workshop in May 2022 and adopted by Cg-19 as a part of the G3W concept









GHGs Earth's Observing Systems is building on Weather experience



Implementation plan: G3W stages and timeline

Where WMO and GOOS are well-connected

Requirements

- Rolling Review of Requirements: climate (GCOS/OOPS), other ocean application areas (incl. marine services)
- Ocean Observing Co-Design: WMO co-investment 70 kCHF for 2024

Implementation

- Support to Observation Coordination Group and networks
- OceanOPS metadata & integration with WIGOS tools
- consultation on GBON expansion
- G3W Implementation Plan: GOOS BGC engagement

Delivery

Real-time data delivery through WMO Information System

Administrative


- WMO is employer of 6.5 members of the GOOS Management Team (OOPC, OCG support, OceanOPS; 1.5 on regular budget)
- Operating Plan foresees regular funding contribution for GOOS












Where there are opportunities to exploit

- prediction and ETOOFS connection to relevant WMO groups: WIPPS, SC-MMO, model development; consultation on ETOOFS ToRs – as WMO has a responsibility with IMO to issue maritime safety warnings, it needs an ocean prediction standards-setting body, and would prefer to do this jointly with GOOS
- clearer routes for GOOS contributions to WMO Technical Regulations including Manuals and Guides of INFCOM and SERCOM
- strong connectivity from surface meteorological networks under GOOS to WMO service delivery. Opportunity of WMO-IMO Symposium, September 2024
- WMO Polar activity (sea ice & safety services, regional climate center) and the proposed GOOS Arctic task team
- Clearing up sticking points in governance to efficiently prioritize win-win solutions for GOOS and for WMO
 - using JCB, INFCOM Management Group GOOS SC, evolving AG-Ocean, ensuring connection to SERCOM (early warning, marine, climate services)



Looking forward

Good ingredients to pull together in parallel directions with all the mechanisms at our disposal

- new generation of leadership at IOC and WMO
- increasing international focus on the ocean, on climate action
- increasing need for ocean observations for operational weather, climate, and marine services



Thank you.



wmo.int